By John Aitken









Level 5 of the National League or Level 9 on the Pyramid League System has 14 Divisions which can promote to either to the Northern Premier League Division One North or South, Isthmian League Division One East, North & South or to the Southern League Division One Central or South West if the clubs meet the Grading Standards for the Leagues. The road directions are national directions and not local ones!

Level 6 of the National League or Level 9 on the Pyramid League System are promoted to Premier Division level Five or are relegated to the Middlesex County League, Surrey Elite League or Thames Valley Football League Premier Division.

#### The symbols are:



= Local Bus



= Car



= Rail Train company



= London Underground Transport



→ = Walking Distance



= Metro



= Ferry



= DLR



= London Overground

John Aitken The Editor

#### The leagues at these Levels are:

3	Combined Counties Premier Division (Level 9)
33	Combined Counties League Division One (Level 10)
57	Eastern Counties League Premier Division (Level 9)
85	Eastern Counties League Division One North (Level 10)
109	Eastern Counties League Division One South (Level 10)
133	Essex Football League (Level 9)
157	Hellenic League Premier Division (Level 9)
181	Hellenic League Division One East (Level 10)
198	Hellenic League Division One West (Level 10)



### **Combined Counties Football League**

#### **Premier Division**

This is a Level 9 Division on the Pyramid or Step 5 on the National League System leading to the Southern League Central Division One

# **Abbey Rangers**

Ground – Addlestone Moor Ground, Addlestone Moor, Aldderstone KT15 2QH

Telephone: 01932 422962

Founded: 1976

Capacity: 1,500 (100 Seated)
Team Nickname: Rangers

#### **Driving to the Ground**



Take the M25 to junction 11 from the south take the third exit and from the North the first exit onto the A317 and at the next roundabout take the third exit onto Alderstone Moor and the ground is 100 yards in front



#### **Public Transport & Walking**





→ 8 mins

Take the South Western train to **Addlestone Railway Station** then come out of the main entrance and turn left walk to the top of Station Road and then at the second roundabout cross the road take a left into Woodburn Road and follow the path and the entrance to the ground is on the right just past the Woodburn Arms.

#### Admission

£6 for Adults,

£2 for concessions

£1 for children or free if they come in with an Adult

#### **Programmes**

£1.00

# **Ascot United**

Ground - Ascot Racecourse, Car Park 10, Winkfield Road, Ascot SL5 7LJ

**Telephone** - 07798 701995 **Nickname**: The Yellamen

Founded: 1965

**Capacity:** 1,000 (100 Seats)

#### **Driving to the Ground**



From the North take the M40/A40 to Holyport roundabout then take the first exit onto the A308 then take the fourth exit at the next roundabout onto the A330 then at Holyport Lodge takea sharp left then at the junction go straight on into Holyport Road then right into Moneyrow Greens and continue to Finfield then take a right at the crossroads for Ascot, then first left into Drift Road and at the end take a left for Windsor and at the roundabout take the second exit, third exit at the next roundabout onto the A332 then go on straight on at the next two roundabout and at the Heatherwood Hospital roundabout take the first exit onto Ascot High Street and at the first mini-roundabout go straight. At mini roundabout at end of High Street turn left along A330 Winkfield Road and then go under bridge and take first right signposted Car Park 7 & 8and then continue forwards past golf club, through gates and follow the track to the end.



From the South take the M3 to junction 3 then take the first exit at the roundabout on the A332 then keep to the right filter and take the road up the Kings Ride to Heatherwood Hospital roundabout take the first exit onto Ascot High Street and at the first mini-roundabout go straight. At mini roundabout at end of High Street turn left along A330 Winkfield Road and

then go under bridge and take first right signposted Car Park 7 & 8and then continue forwards past golf club, through gates and follow the track to the end.

Please arrive from Ascot High Street as some sat navs will direct you by a back road which ends in a locked gate and you will have to retrace your route



#### **Public Transport & Walking**





**→ 22 mins** 

Train to **Ascot Railway Station** then walk up Station Hill till you get Bar 1 in front on you then take a right and then left and first right in Course Walk and at the end take a left into Winkfield Road and walk under the railway course and then take the first right for the Golf Course then take the track right and follow it up to the ground



#### Admission

Adults £6

Concessions and Children £1

Programme

£1.00

# **Badshot Lea**

Ground - Wey Court, Farncombe, Godalming, GU7 3JE

**Telephone** - 01483 417520

Founded: 1904

**Capacity:** 1,976 (200 Seated) **Team Nickname:** The Baggies

#### **Driving to the Ground**



Take the M25 to Junction 10 and take the third exit at the roundabout and from the south it's the first exit onto the A3 and continue onto the Guilford By-pass and leave the by-pass onto the B3000 and then at the roundabout take the second exit and at the next roundabout take the second exit onto the A3100 pass the Three Lions pub on the left and then turn left into Wey Court immediately after the Leathern Bottle pub. Parking: Please note that the club car park is for players and officials only. Spectators are asked to use the public car park next door to the ground.



#### **Public Transport & Walking**





→ 8 mins

Turn left at **Farncombe Railway Station** walk down the road and take a left into Summer Road then first right into St Johns Road then first left into Fern Road then first right into Kings Road and the end turn right then first left after the Leather Bottle pub the ground is on the right.

The alternative is to cross the station bridge take a left at the end walk down to the cricket ground and then right across the cricket ground then across the part of the Golf course (don't get caught by the mad golfers) the ground is on the right.

#### **Admission**

£6 for Adults,

£3 for concessions

£2 for children or free if they come in with an Adult

#### **Programmes**

£1.50

# **Bansted Athletic**

Ground - Merland Rise, Tadworth, KT20 5JG

**Telephone** - 01737 350982

Founded: 1944

Capacity: 1,500 (100 Seated)
Team Nickname: The A's



#### **Driving to the Ground**



From East on the M25 take junction 8 and the first exit and from the west the third exit onto the Brighton Road and go straight on at the first roundabout and the Tadworth roundabout and take the second exit onto Tadworth Street.

Continue down the road and take the second right onto Tadome Road and at the end take a left and then at the mini roundabout take the second exit onto Epsom Way and just before the railway bridge take a right into Preston Lane and follow the road left into Merland Rise and take a right after the church the club have a small car park behind the main stand.

#### **Public Transport & Walking**





 $\rightarrow$  9 mins

Train to **Tattenham Corner Railway Station** walk up the approach and turn right past Lloyds Pharmacy and keep on walking the road changes to Great Tattenham then take the first right into Merland Rise then take the fifth left and then take a sharp left up the lane to the ground it's a 800 yard walk.

#### Admission

£5 for Adults,

£2 for concessions

£1 for children or free if they come in with an Adult

#### **Programmes**

£2.00

# **Camberley Town**

Ground - Krooner Park, Krooner Road, Camberley, GU15 2QW

**Telephone** - 01276 65392

Founded: 1894

**Capacity:** 2,000 (190 Seated) **Team Nickname:** The Krooners

#### **Driving to the Ground**



Take the M25 to Junction 13 and then take the fourth exit and then leave the M25 at junction 12 and take the first exit onto the A3 and leave the A3 for Frimley and Farnborough and at the roundabout take the second exit and they take the first exit for Frimley and then at the roundabout take the first exit and go straight on at the next and continue till Eden Vauxhall and then take the third left into Kronner Road and the ground is in front of you after 50 yards.



#### **Public Transport & Walking**











→ 2 mins

Train to **Camberley Railway Station** then walk out of the main entrance and walk up to Pembroke then take the Stagecoach South 1 from Stop D to the Royal Standard pub then walk across the road down Krooner Road the ground is at the end.

#### **Admission**

£6 for Adults,

£3 for concessions

£2 for children or free if they come in with an Adult

#### **Programmes**

£1.50

# CB Hounslow United

Ground - Osterley Sports Club, Tentelow Lane, Norwood Green, Southall, UB2 4LW

**Telephone** - 0208 574 7055

Founded: 1989

Capacity: 2,100 (100 Seated)
Team Nickname: United



#### **Driving to the Ground**



Take the M25 to Junction 15 and then merge onto the M4 and take junction 3 for Hayes then at the roundabout take the first exit on to Parkway then take the third exit onto Hayes Road then take the first right after Drinks (on the Left) into the first right into Covent Way and then first left into North Hyde Lane and at the North Star mini roundabout go straight on by taking the left fork and at the road take a right then first left and at the primary school take a left and go straight on at the next roundabout and the ground is on the right after 200 yards.



#### **Public Transport/Walking**





→ 12 mins

Train to **Southall Railway Station** then left out of Southall station into South Road, left at roundabout into Merrick Road, right at next roundabout to stay in Merrick Road, straight over next roundabout then left into Havelock Road, right into Poplar Avenue and over bridge, left to remain in Poplar Avenue and ground is opposite junction with Tentelow Lane at end.

#### Admission

£5 for Adults.

£2 for concessions

£1 for children or free if they come in with an Adult

#### **Programmes**

£2.00

# Cobham

Ground - Leg of Mutton Field, Anvil Lane, Downside Bridge Road, Cobham, KT11 3EP

**Telephone** - 07757 980497

Founded: 1890

**Capacity:** 2,000 (200 Seated) **Team Nickname:** The Hammers



#### **Driving to the Ground**



Leave M25 at junction 10 and from the east take the first exit and from the west take the third exit onto Portsmouth Road then take the first exit and at the roundabout take the third exit onto the A245 go straight on at the first roundabout and at the second take the second exit into Between Streets and then at Waitrose turn right down Downside Bridge Road then just past the car park take a right up the lane to the ground.

#### **Public Transport & Walking**











→ 4 mins

Take the South Western train to **Surbiton Railway Station** and then walk up to the roundabout and go straight on and then walk up to the clock tower do a left right into The Crescent and at the end take a left into Grove Road walk past the pub till you reach Cleveland Road and then take a left to bus stop MP and take the **Stagecoach South 715 bus** to Waitrose on Cobham High Street and then take a left cross the road walk across the park to the ground.

#### **Admission**

£5 for Adults.

£2 for concessions

£1 for children or free if they come in with an Adult

#### **Programmes**

£2.00

# Colliers Wood United

Ground - Wibbandune Sports Ground, Robin Hood Way, Wimbledon London SW20 0AA

**Telephone** - 0208 942 8062 (and Fax)

Founded: 1874 (Vandyke FC) Capacity: 2,000 (100 Seated) Team Nickname: The Wood

#### **Driving to the Ground**



#### South

Take the M25 to junction 10 and take the first exit at the roundabout then head north on the Portsmouth Road (A3) past the Coombe Lane interchange and the ground is situated 800 yards past this junction on the right near a footbridge. However, you have to drive a further mile or so for the turn off marked A3 South (Portsmouth Road) and come back on yourself by taking the fourth exit at Putney Village roundabout to access the ground by staying in the inside lane and indicate early as the turn in to the ground is pretty sharp. Parking on the ground is limited however, so you may prefer to park on the opposite side of the A3 and use the footbridge.





From the North join the M25 anti clockwise and take it to Junction 10 and take the third exit and follow the directions above.

#### **Public Transport & Walking**











→ 5 mins

Train to **New Malden Railway Station** then come out of the main entrance and turn left walk down Dukes Avenue to just past the Fountain Public house there cross the road to Stop F and take **London Transport 265 bus** to opposite the ground then walk back and walk over the bridge and follow the path to the ground which is on the left.

#### **Admission**

£6 for Adults,

£3 for concessions

£2 for children or free if they come in with an Adult

#### **Programmes**

£1.50

# Egham Town

Ground - Runnymede Stadium, Tempest Road, Egham, Surrey TW20 8HX

Main Telephone No: 01784 435226

Founded: 1963

Capacity: 5,500 (450 Seated)
Team Nickname: The Sarnies

#### **Driving to the Ground**



Take the M25 to Junction 13 for Hounslow & Staines and at the roundabout take the second exit for Bagshot and Egham then at the next roundabout take the first exit onto The Ave and at the next roundabout take the first exit onto Vicarage Road then at the Cricket roundabout take the first exit then go straight on at the next roundabout and then first right into Medlake Road then first left into Tempest Road the ground is in front of you if you want a drink before the match do a right then left good food at the Compass bar.



#### **Public Transport/Walking**



Train to Egham then walk up the approach turn left and walk down Station Road to the roundabout walk straight on the first left down Stroud Road then first left down New Wickham Lane at the roundabout walk over the bridge over the M25 then walk straight on at the next roundabout then first left up Medlake Road then first left up Tempest Road the ground is in front of you if you want a drink before the match do a right then left good food at the Compass bar.

#### **Admission**

Adults £10 OAP's/Students £7 Under 16's £3 Under 11 Free

#### **Programme**

£2.00

# Frimley Green

**Ground** - Frimley Green Recreation Ground, Frimley Green Road, Frimley Green, GU16 6SY

**Telephone** - 01252 835089

**Founded** – 1919

Capacity: 5,032 (Seated 765)
Team Nickname: The Commoners

#### **Driving to the Ground**



Take the M25 to Junction 12 and merge on to the M3 South and leave a junction 4 and take the second exit at the roundabout onto the A331 then take the first exit for Frimley Green and at the next roundabout take the third exit into Frimley High Street.

Tehn take the first exit at the next roundabout take the first exit into Church Road and follow it right and at the next roundabout go straight on and just past the School on the right there is the entrance to the ground on the left and it has a small amount of parking for cars

#### **Public Transport & Walking**





 $\rightarrow$  15 mins

Train to **Frimley Railway Station** then up to the far end of the High Street and go up Church Road, to the right of the White Hart pub and at the top of the hill turn right into Frimley Green Road and continue for just under a mile and the entrance to the Recreation Ground is on the left.



#### **Admission**

£6 for Adults, £3 for concessions £2 for children or free if they come in with an Adult

#### **Programme**

£2.00

# **Guilford City**

Ground - Spectrum Football Ground, Parkway, Guildford, GU1 1UP

Telephone -

Founded: 1996 (AFC Guilford) **Capacity:** 1,500 (255 Seated)

Team Nickname: The Sweeney or City



#### **Driving to the Ground**



Take the A3 (from the North) then exit at the Leisure Centre, turn left at traffic lights after exit, and then immediately left into Parkway, past the Premier Inn Hotel. The Spectrum (Leisure Centre) is on brow of hill on the left at the next lights.

Take the A3 (from the South) and exit at A25/A322 junction then take the second exit at the roundabout (A25) and follow the dual carriageway through three sets of traffic lights, past the Premier Inn Hotel. Spectrum (Leisure Centre) is on brow of hill on left at the next lights.

#### Public Transport/Walking











265

Take South Western Train to **Guilford Railway Station** then head to town centre bus station and take **Stagecoach South Park & Ride 100 Bus** to Guildford Spectrum.





→ 18 mins

The alternative is to take the South Western train to **London Road Railway Station Guilford** turn left and walk up Parkway and when you come to Stoke Park walk across the park to the arena it's an 18 minute walk.

#### Admission

£6 for Adults.

£3 for concessions

£2 for children or free if they come in with an Adult

#### **Programmes**

£2.00

# **Hanworth Villa**

Ground - Rectory Meadows, Park Road, Hounslow Road, Hanworth, TW13 6PN

**Telephone** - 020 8831 9391

Founded: 1974 (Brook House FC)
Capacity: 1,500 (100 Seated)
Team Nickname: The Brook



#### **Driving to the Ground**



Take the M25 to junction 12 from the east and from the West and join the M3 then take the sign for A314 onto Hounslow Road take a left and go straight on at the first roundabout then

take left into Park Road and follow it till the bottom of the road and park your car there and take a left a follow the path to the ground.

#### **Public Transport/Walking**





→ 5 mins







→ 5 mins

Train to **Feltham Railway Station** then walk up the station way then take a right into High Street till you get to Aldi then cross the road and take the London United H25 to Castle Way walk down and take the first left and the entrance to the ground is on the left after 100 yards





→ 5 mins





→ 7 mins

The alternatives is to go to **Hampton Railway Station** and walk across and take the **London United 111 bus** to Park Road then walk back down Hounslow Road and follow the path the ground.



#### **Admission**

£5 for Adults,

£1 for concessions

£1 for children or free if they come in with an Adult

**Programmes** 

£2.00

# Knaphill

Ground - Brookwood Country Park Ground, Strathcona Road, Knaphill, GU21 2AY

Telephone - 01483 475150 Founded: 1924 (Hillside FC) Capacity: 1,000 (100 Seated) Team Nickname: The Knappers

#### **Driving to the Ground**



Take the M25 to junction 10 at the roundabout from the east take the third exit and from the west take the first exit onto the A3 then after 300 yards take the exit for Burpham A3100 and go straight on at the first roundabout and at Sainsbury roundabout take the second exit onto Clay Road and at the end take a right and go the roundabout and do a full U turn onto (Third Exit) Woking Road and then first left onto Bundershot Road and take the third left after crossing the railway bridge into Small Heath Road

At the end take a left and then first right into Blackhorse Road and continue till you cross the railway bridge then take the first right into Heritage Way and at the roundabout take the first exit and then first left and first right it will take you to the ground.



#### **Public Transport**







→ 5 mins

Train to **Woking Railway Station** then walk over to stop 2 and take the **Arriva West Sussex Max 35 Bus** and get off at Hermitage Woods on Lower Guilford Road from there walk down to the roundabout then take first right cross the road and take the lane to the ground

#### Admission

£6 for Adults.

£3 for concessions

£2 for children or free if they come in with an Adult

#### **Programmes**


£2.00

# Molesey

Ground - Walton Park, 412 Walton Road West, Molesey, Surrey KT8 0JG

Telephone - 0208 979 4283 Nickname: The Rocks Founded: 1885

**Ground Capacity**: 2,150



#### Public Transport & Walking



Train to **Hampton Court Railway Station** walk out of the approach take a slight left walk up to the garage showroom there cross the road and walk down Bridge Street at the first roundabout walk straight on and at the next Garage turn right into Arnison Road and at the end turn left into Manor Road walk down to Points Arms then turn right on Walton Road walk up the road there is a sign for the ground there walk up the lane to the ground.

#### Admission

£6 for Adults,

£3 for concessions

£2 for children or free if they come in with an Adult



**Programmes** 

£2.00

# Raynes Park Vale

Ground - Prince Georges Fields, Grand Drive, Raynes Park SW20 9NB

**Telephone** - 0208 540 8843

Founded: 1928 (Southern Railway FS merged with Malden Vale FC (1968) 1995)

Capacity: 1,500 (100 Seated)
Team Nickname: The Vale



#### **Driving to the Ground**



Take the M25 to junction 10 and take the first exit from the east or third form the west onto the A3 and then take the A293 for Wimbledon and keep on the right onto Beverley Way then at the lights take a right into Grand Drive then take the first left between the houses park there and walk inot the park and the ground is on the right.

#### **Public Transport & Walking**





→ **10** mins

Take the South Western train to **Raynes Park Railway Station** turn left into Grand Drive cross Bushey Road at the traffic lights turn right and continue up Grand Drive for 400 yards entrance on the left follow drive to clubhouse.

#### Admission

£6 for Adults,

£3 for concessions

£2 for children or free if they come in with an Adult

#### **Programmes**

£2.00

# Redhill

Ground - Kiln Brow Three Arch Road Redhill RH1 5AE

**Telephone**: 01737 762129 **Nickname**: The Lobsters

Founded: 1894

Ground Capacity – 2000 (200 Seated)



#### **Driving to the Ground**



Take the M25 to Junction 8 and coming anti clockwise take the third exit and from anti clockwise take the first exit at the roundabout and then follow the sign posts to Reigate on the A217 / Reigate Hill. At the bottom of the hill, go over the level crossing and follow the road around to the left to join the A25. Keep in the middle lane and at the traffic lights by Reigate College follow the road round to the right and then left on the A217 again (Bancroft Road).

At the traffic lights opposite Morrisons turn left on to Bell Street, which becomes Cockshot Hill. Follow the road over the hill, past Canons to the traffic lights in Woodhatch where you turn left onto the A2044 / Woodhatch Road. AT the mini-roundabout turn right to stay on the A2044. This is a straight road and at the first bend turn left onto Maple Road. At the junction with the A25 turn left and then immediately right onto Three Arch Road. The ground is on your left and the entrance to the free car park is the first turning on the left before the railway bridge.

#### **Public Transport**





100, 400, 420 or 430



→ 3 mins

Train to **Redhill Railway Station** and take the **Metrobus 100, 400, 420 and 430 buses**. All of these bus routes stop at Kiln Brow and the ground just a few yards from the entrance to Kiln Brow on the right. The 420 will drop you across the road and walk towards the hospital, and cross the road but take the care.

#### **Admission**

£7 for Adults, £4 for concessions £1 for children

#### **Programmes**

£2.00

# Sheerwater

Ground - Kingfield Stadium Kingfield Road, Woking GU22 9AA

**Telephone** - 07791 612008

**Founded** – 1958

**Capacity:** 6,000 (2,500 Seated) **Team Nickname:** The Sheer



#### **Driving to the Ground**



Exit M25 Junction 11 takes the A317 and then the A320 towards Woking. Continue on the A320 through Woking town centre. Then follow the road left over the Railway Bridge and passing a Woking Community Hospital on your left you will come to a fork in the road, take the left fork into Claremont Road towards Old Woking then at the bottom of Claremont Road turn left onto Kingfield Road and the entrance to the ground is down on the right opposite the Leisure Centre.



Chris Lane Terrace





Exit M25 Junction 10 and follow A3 towards Guildford. Leave at next junction onto B2215 through Ripley and join A247 to Woking. Turn right at the roundabout into Wynch Hill Lane, towards Old Woking and this road leads into Kingfield Road and the entrance to the ground is down on the right opposite the Leisure Centre.



The Main Stand

#### **Public Transport & Walking**





→ 15 mins

Train to **Woking Railway Station** which is about a mile away from the ground and is around a 15-minute walk. Exit the station on the opposite side of the station to the town (Station Approach/Oriental Road side) and then turn Right down Station Approach and at the bottom, turn left onto Claremont Road. At the end of Claremont Road turn left on Wynch Hill Lane, which then becomes Kingfield Road when you cross the bridge then cross the road and go down Westfield Avenue past the Rifle Club on your left and the ground is 200 yards down the left. Or continue and take a right into the Car Park and walk up to the ground.



The Main Stand

#### Admission

£5 for Adults,

£2 for concessions

£1 for children or free if they come in with an Adult

#### **Programmes**

£2.00

# Southall

**Ground** – The Gore, Wymers Wood Road, Burnham SL1 8JG Club Address 90-92 High Street, Southall, UB1 3DB

**Founded - 1871** 

Capacity: 2,500 (300 Seated)
Team Nickname: The Hall



The new Stand at The Gore Ground

#### **Driving to the Ground**

#### North



From junction 7 of the M4 you need to take a left turn at the roundabout onto the A4 (Signposted Maidenhead). You will go straight on through a set of traffic lights and when you reach a roundabout with a Sainsbury's Superstore on your left you turn right into Lent Rise Road.

Follow this road through the traffic lights, under the railway bridge, over the double mini roundabouts passing the petrol station on your right, past the Brickmakers Arms on the right, past The Pheasant pub on your left, straight through the double roundabouts and then fork right into Wymers Wood Road. Look for the sign Pines Hotel. The entrance to the ground is 50 yards on the right after turning into Wymers Wood Road.

#### South



From junction 2 of the M40 follow the A355 to Slough and take a right turn onto the A4. When you reach the roundabout with M4 signposted to the left follow the directions above and it is not advisable to take any short cuts cross country from the M40(J2) as Dropmore Road is impassable for coaches or mini-buses as it has a height limit 13'3".

#### **Public Transport & Walking**





→ **26** mins

Take South Western train to **Burnham Railway Station** and walk up the lane then take a left and walk up the hill till the junction and take a slight left into Burnham Lane walk for about 600 yards at the lights walk straight on into Hog Fair Lane and continue on Britwell Road then continue on Gore Road at the end of the road at the double mini roundabout take a right into Taplow Road then about 30 yards down the road then take a right the ground is about 30 yards on the right.











→ 8 mins

Take South Western train to **Taplow Railway Station** walk out onto Bath Road and get the east bound **Cortney 53 bus** going to Wrexham Park Hospital and get off at the corner of Bredward Close and Gore Road and at the end of the road at the double mini roundabout take a right into Taplow Road then take the first right the ground is about 30 yards on the right.

#### **Admission**

£6 for Adults,

£3 for concessions

£2 for children or free if they come in with an Adult

#### **Programmes**

£1.00

# **Spelthorne Sports**

Ground - Spelthorne Sports Club, 296 Staines Road West, Ashford Common, TW15 1RY

**Telephone** - 01932 783625

**Founded - 1922** 

Capacity: 1,500 (50 Seated)
Team Nickname: The Spelly



#### **Driving to the Ground**



Take the M25 to Junction 12 and join the M3 and then exit junction 1 on the M3 then at the roundabout take the first exit and the ground is 300 yards on the left and the entrance is just past the bus stop with a moderate amount of parking.

#### **Public Transport & Walking**













→ 2 mins

Train to **Sunbury Railway Station** and walk up to Green Road at the North bound stop and either take the **Transport for London 216, 555 or 290 buses** to outside the ground then walk 50 yards turn left and the ground is on the left.

#### **Admission**

£6 for Adults,

£3 for concessions

£2 for children or free if they come in with an Adult

#### **Programmes**

£2.00

# Sutton Common Rovers

Ground - The Borough Sports Ground, Gander Green Lane, Sutton, Surrey, SM1 2EY

Telephone – 020 8644 4440 Founded – 1978 (Inrad FC) Capacity: 5,032 (Seated 765) Team Nickname: The Commoners

#### **Driving to the Ground**



#### South

Travel along the M25 to junction 8; follow the A217 for approx 6 miles Signposted Sutton, at the Belmont roundabout turn left and follow the A217 Signposted London do not take the road to Sutton. Continue on the A217 until you pass the fire station on your right, and then take the right hand lane and by the Gander Inn (on the left), turn right into Gander Green Lane. The Borough Sports Ground is about 200 yards up this road on the left hand side







Exit the M25 at junction 10, and follow the A3 Signposted Esher and Kingston until Tolworth, and then exit, the dual carriage way Signposted Sutton A240. At the roundabout, turn right to Sutton. Follow the A240 for approx. 2 miles, and then at the Organ Inn junction take the left hand turning on to the A24 Signposted London. Follow the A24 for approx 2 miles, going straight over the North Cheam cross-roads. Just after St Anthony's Hospital, turn right into Gander Green Lane. Follow Gander Green Lane, continuing straight over the traffic lights at the junction of the A217. The football ground is on the left hand side.

#### **Public Transport & Walking**





 $\rightarrow$  2 mins

The ground is right beside **Sutton Railway Station** it's come out of the station and then turns right and the ground is just up the lane.

#### **Admission**

£7 for Adults,

£3 for concessions

£2 for children or free if they come in with an Adult

#### **Programmes**

£2.00



# **Division 1**

Level 6 FA National League System or Level 10 of the Pyramid with Promotion to Combined Counties Premier Division

# **AFC Hayes**

Ground - Farm Park Kingshill Avenue Hayes UB4 8DD

Main Telephone No 0208 845 0110 Founded: 1974 (Brook House FC) Capacity: 1,500 (100 Seated) Team Nickname: The Brook



#### **Driving to the Ground**



Take the M25 to Junction 16 and join the M40 towards Uxbridge and continue onto the A40 then exit the A40 at the A4180 ramp to Hayes and Yeading and then at the roundabout, take the third exit onto West End Road/A4180 and drive for about a mile to the next roundabout there take the fourth exit into Yeading Lane

Travel down the Lane till the lights at the medical centre and get in the right hand lane and take a right into Kingsmill Avenue and after 400 yards just after the bend take a right just after Kingsmill Close to the ground.

#### **Public Transport**





90

Take the Central Line Underground Line to **Northolt Underground Station**, walk out and across the road then take the **Transport for London Bus 90** to Kingshill Close, Hayes walk down past Kingshill Close cross the road and take the lane to the ground on the right.

#### **Admission**

Adults £6
OAP's/Students £4
Under 16's £2
Children under 12 Free with Adult

#### **Programme**

£2.00

# **Ash United**

Ground - Shawfield Stadium, Shawfields Road, Ash, GU12 6RE

**Telephone** - 01252 320385

**Club Office**: 01252 345757 (and fax)

**Founded** – 1911

Capacity: 2,500 (Seated 350)
Team Nickname: The Green Army

#### **Driving to the Ground**



Take the M25 to junction 10 and from the east take the third exit and from the west take the first exit onto A3 and just over nine miles take the left fork onto the A331 then continue onto the A31.



Then after five miles take the slip road for Canterbury/ Aldershot A331 then at the roundabout take the third exit onto the A331 then take the exit for Woking A332 then take the third exit at the roundabout and at the next roundabout at the Greyhound Pub take the first exit the ground is 500 yards on the left but take the first left into Youngs Drive for parking.

#### **Public Transport & Walking**





2 mins



→ 3 mins

Train to **Ash Vale Railway Station** then take the **Stagecoach in Surrey 3 bus** to Shawfield Road then first left into Youngs Drive the ground is on your left.





**→ 18 mins** 

It's a 18 minute walk to the ground you turn right out the Station and walk down Ash Church Road till you get to Grange Church Centre then take a right into Church View then follow it right and then left and then right then first right into Longacre and follow it right and then take a left and this will bring you out to Shawfield Road cross the road and turn right then first left in Youngs Drive and the ground is on the left after about 100 yards.

#### Admission

£6 for Adults,

£2 for concessions

£1 for children or free if they come in with an Adult

#### **Programmes**

£2.00

# **Bagshot**

Ground - The Kennels, Kennel Lane Southwood GU14 0NG

**Telephone**: 07341 836460

**Founded** – 1906

Capacity: 1,032 (Seated 65)
Team Nickname: The Baggies

#### **Driving to the Ground**



Take the M25 then join the M3 at Junction 12 first exit from the west and third exit at the roundabout and take the M3 to junction 4A and at the roundabout take the second exit onto the A327 then take the first exit after 200 yards and then first exit at the roundabout and at the next roundabout go around it and then take the first exit into the Kennels and the ground entrance is on the left and there is a small amount of parking at the ground



#### **Public Transport**





→ 2 mins





→ 8 mins

Train to **Farnborough Main Station** then from the Ham & Blackbird Stop L take the **Stagecoach in Hants and Surrey 10** bus to Trunk Road then walk down the path to Summit Avenue then turn right walk straight past the BMW roundabout and then take the first left and walk down Kennels Lane watch this there is no path and the entrance for the ground is on the left after about 100 yards

#### **Admission**

Adults £5 OAP's/Students £3 Under 16's £2

# **Bedfont & Feltham**

Ground - The Orchard, Hatton Road, Bedfont, TW14 9QT

**Telephone**: 020 8890 7264

Founded – 2012 (Merger of Bedfont and Feltham FC)

Capacity: 1,032 (Seated 100)
Team Nickname: The Yellows

#### **Driving to the Ground**



Take the M25 to Junction 4 and take the first exit at the roundabout and from the south it's the third exit onto the A3113 and at the next roundabout take the second exit and go straight on at the next roundabout onto the southern Perimeter Road and at Heathrow Airport roundabout take the third exit onto Beacon Road and second exit onto Stanwell Road

and go straight on at the crossroads and then take the first right into Hatton Road and the ground is across from the Duke of Wellington Pub with parking



#### **Public Transport & Walking**











→ 1 mins

Train to **Feltham Railway Station** then take the **London Transport H25 bus** and get off at Myrtle Avenue and it's a 1 minute walk to the ground.







→ 9 mins

Take the Piccadilly line to **Hatton Cross Underground Station** walk out the main entrance at the crossroads cross the road and then walk and take the first right into Hatton Road the

ground is on the right about 9 minutes' walk just past the Social Club walk through the gates and up the lane to the ground.

#### **Admission**

£5 for Adults,

£2 for concessions

£1 for children or free if they come in with an Adult

#### **Programmes**

£2.00

# **British Airways**

Ground - Robert Parker Stadium, Short Lane Stanwell TW19 7BH

**Telephone:** 01784 245908

**Fax:** 01784 253913 **Founded:** 1945

**Capacity: 3,000 (250 Seated)** 

Team Nickname: BA

#### **Driving to the Ground**



Take M25 to Junction 13 then leave motorway to join A30 towards London then stay on A30 through Crooked Billet Roundabout and go towards Ashford Hospital. Then after passing hospital at a large crossroads, stay on A30 and take the third left hand turn by the blue footbridge over the road into Short Lane. Ground is signposted from main road with the ground is about quarter of a mile on the right hand side (Signposted) down Short Lane.



#### **Public Transport/Walking**





→ 2 mins





→ 6 mins

Take the Piccadilly Line to **Hatton Cross Underground Station** then walk out and take the **London Transport 203 Bus** to Bedford Road there then take a left into Long Lane and the ground is 200 yards on the left.





 $\rightarrow$  2 mins





→ 6 mins

Train to **Heathrow Terminal Five Railway Station** then walk up to Stand 8 and take the **Carlone Limited bus 442** bus to Long Lane then walk back to the Poole Road cross over then take a right then take the first right into Short Lane and the ground is on the left after 100 yards.

#### Admission

£6 for Adults.

£3 for concessions

£1 for children or free if comes in with an Adult

#### **Programmes**

£1.00

# Chessington & Hook United

Ground - Chalky Lane, Chessington, Surrey KT9 2NF

**Telephone** - 01372 745777

**Founded** - 1921

**Capacity: 3,000 (Seated 150)** 

Team Nickname: The blues or Chessy

#### **Driving to the Ground**



From the west take junction 9 and take the first exit at the roundabout but coming from the east on the M25 you take the Junction 9 and at the roundabout take the third exit onto the A243 and at the next roundabout take the third exit onto the A243 Letherhead Road and just past the Beefeater Vampire Pub take the first right down a narrow road and the ground is on the left after about 100 yards



#### **Public Transport & Walking**





**→ 15 mins** 

Train to **Chessington South Railway Station** walk up the approach road turn right into Garrison Road then at the end turn left down Leatherhead Road past the Business Park and its first on the left it is about a 15 minute walk

#### **Admission**

£5 for Adults,

£2 for concessions

£1 for children or free if they come in with an Adult

#### **Programmes**

£2.00

### Cove

Ground - Oak Farm, Squirrel Lane, Cove, GU14 8PF

**Telephone**: 01252 543615

**Fax**: 01252 519031 **Founded** – 1897

Capacity: 2,500 (Seated 165) Team Nickname: The Wasps



#### **Driving to the Ground**



Take to Junction 12 on the M25 and merge onto the M3 south then at junction 4 take the A331 for Guilford and at the roundabout take the second exit onto the A331 and then take the second slip road for A325 Farnborough and at the roundabout take the third exit and then straight on at the next roundabout then first exit at the next roundabout onto the A325 Farnborough Road.



After 400 yards you will come up to lights go into the right lane and turn right into Prospect Avenue then take the first exit at the next roundabout and straight on at the next roundabout and at the next mini roundabout take the second exit then first right and then left into Squirrell Lane and the ground is at the end on the left.

#### **Public Transport & Walking**





 $\rightarrow$  15 mins

Train to **Farnborough Railway Station** walk up the approach turn right walk down Union Street then turn right over the railway bridge into Prospect Road then take the second left first right then first left into Squirrels Lane the ground is at the end of the lane

#### **Admission**

£6 for Adults.

£3 for concessions

£2 for children or free if they come in with an Adult

#### **Programmes**

£1.50

### **Epsom & Ewell**

Ground - The High Road Chipstead CR5 3SF

**Telephone/Fax**: 01737-553250

Founded – 1918 (Epsom Cricket Club FC)

Capacity: 2,032 (Seated 150)
Team Nickname: The Salts



#### **Driving to the Ground**



From junction 7 on the M25 heading north on the M23 which soon becomes the A23, or south from Croydon on the A23 and then follow the A23 towards Coulsdon and take the Coulsdon bypass signposted M23 and Gatwick.

At the second set of lights after leaving the bypass turn right into Star Lane (there is a BP garage on the corner) and follow Star Lane into Elmore Road, keeping the church and the green on your left until reaching the crossroads with High Road. Turn left (Signposted Lower Kingswood & Reigate) and parking is 200 yards on your left. To walk to the ground leave via the car park entrance turn left and the clubhouse and turnstiles are a further 200 yards along the main road.

#### **Public Transport & Walking**





ightarrow 19 mins

Train to **Chipstead Railway Station** there it is about 1.1/4 miles to the ground, up a very steep and narrow hill with no pavements. Come out of the station walk down Hazelwood Way this will take you straight to the ground (**wear a reflective jacket**).





→ 2 mins





→ 26 mins

The alternative is to take the train to **Coldson Railway Station** then the **London General 405 bus** to Hooley, Church Lane Avenue from there it's a 24 minute walk uphill up Church Lane to the crossroads then turn left and walk down Hogcross Lane for a mile then at the next crossroads turn right into Hazelwood Way after the white house take a right for the the ground (*Where reflective clothing.*).

For night games then taxi from **Coldson Railway Station** and book a return for the end of the game.

#### Admission

£6 for Adults,

£3 for concessions

£2 for children or free if they come in with an Adult

#### **Programmes**

£2.00

# Eversley & California

Ground - Fox Lane Park, Bob Schofield Way Eversley RG27 0NS

**Telephone**: 01189 732400

**Founded** – 1910

Capacity: 1,032 (Seated 100) Team Nickname: The Boars



#### **Driving to the Ground**



Take the M25 to Junction 4 and then merge onto the M3 then take junction 4A for Farnborough and at the roundabout take the first exit and at the next roundabout take the third exit and go straight on at the next one and take a left into Handford Road at the Cricketers Signpost and continue to the next main roundabout there take the first exit onto Reading Road then take the fifth right into Fox Lane and follow it right into the Cemtex sight then then take first left into Bob Schofield Way and the ground is at the end of it with a small amount of parking.

#### **Public Transport & Walking**





6 mins





**→ 21 mins** 

Train to **Blackwater Railway Station** then walk down the concourse to London Road there take a right and walk down to Aldi take a right cross the road and take the **Stagecoach South 3 bus** to Home Park Road then wait for the **Stagecoach South 2 bus** to Robins Grove Crescent in Yateley from there it's a mile walk you take the first left cross the road and take the first right into Castor Court and walk to the end there take a left onto Eversley Road then take the third right into Fox Lane and follow the road right after the farm then take first left into Bob Schofield Way and the ground is at the end of it.

#### **Admission**

£5 for Adults,

£2 for concessions

£1 for children or free if they come in with an Adult

#### **Programmes**

£2.00

### **Farnham Town**

Ground - Memorial Ground, Mead Lane off West Street, Farnham, GU9 7DY

**Telephone:** 01252 715 305

**Founded** – 1906

Capacity: 1,500 (Seated 60) Team Nickname: Town



The Enclosure & Stand

#### **Driving to the Ground**



Take the M25 to Junction 10 and from the west take the third exit and from the east take the first exit onto the Portsmouth Road (A3) then after about ten miles take the left for A331 Fareham and Aldershot and follow the signs for A31.

At the Shepherd roundabout take the first exit onto the A31 and at the next take the third exit into West Street and at the next roundabout take the second exit into Crosby Way follow it round and park there and then walk up Mead Lane and the ground entrance is on the left after 50 yards.

#### **Public Transport & Walking**





 $\rightarrow$  6 mins

Train to **Farnham Railway Station** then walk out on to South Street and turn left and walk up to the end and the town centre then turn left and the then second left after St Andrews church and the ground is at the bottom of Mead Lane on the right.

#### **Admission**

£6 for Adults,

£3 for concessions

£2 for children or free if they come in with an Adult

#### **Programme**

£2.00

# FC Deportivo Galicia

Ground - Bedfont Sports Recreation Ground Hatton Road Bedfont TW14 8JA

Telephone: 0208 831 9067

**Founded** – 1968

Capacity: 3,000 (Seated 200) Team Nickname: Depro



#### **Driving to the Ground**



Take the M25 to Junction 4 and take the first exit at the roundabout and from the south it's the third exit onto the A3113 and at the next roundabout take the second exit and go

straight on at the next roundabout onto the southern Perimeter Road and at Heathrow Airport roundabout take the third exit onto Beacon Road and second exit onto Stanwell Road and go straight on at the crossroads and then take the first right into Hatton Road and just before the Duke of Wellington Pub take a right and the ground is in front of you

#### **Public Transport & Walking**





→ 2 mins







Train to **Hatton Cross Underground Station** then take the **London Transport H25 bus** and get off at Myrtle Avenue and it's a 1 minute walk to the ground.







 $\rightarrow$  9 mins

Train to **Hatton Cross Underground** walk out the main entrance at the crossroads cross the road and then walk and take the first right into Hatton Road the ground is on the right about 9 minutes' walk just past the Social Club walk through the gates and up the lane to the ground.

#### **Admission Price**

£3 Adults £1 for OAP and Under 16

# Fleet Spurs

Ground - Southwood Ground, Kennels Lane, Farnborough GU14 0ST

Telephone: 07941 005579

**Founded** – 1951

Capacity: 1,000 (Seated 65) Team Nickname: The Spurs

#### **Driving to the Ground**



Take the M25 then join the M3 at Junction 12 first exit from the west and third exit at the roundabout and take the M3 to junction 4A and at the roundabout take the second exit onto the A327 then take the first exit after 200 yards and then first exit at the roundabout and at the next roundabout go around it and then take the first exit into the Kennels and the ground entrance is on the left and there is a small amount of parking at the ground



#### Public Transport









→ 8 mins

Train to **Farnborough Main Station** then from the Ham & Blackbird Stop L take the **Stagecoach in Hants and Surrey 10** bus to Trunk Road then walk down the path to Summit Avenue then turn right walk straight past the BMW roundabout and then take the first left and walk down Kennels Lane watch this there is no path and the entrance for the ground is on the left after about 100 yards

#### Admission

Adults £5 OAP's/Students £3 Under 16's £2

# **Godalming Town**

**Ground** - Wey Court Meadrow Godalming GU7 3JE

Main Telephone No: (1483) 417 520 Founded: 1950 (Godalming United FC)

Capacity: 3,000 (250 Seated)
Team Nickname: The G

#### **Driving to the Ground**



Leave the M25 at Junction 10 and go south on the A3 then take B3000 exit on the southbound A3 (Signposted Godalming/Farnham). At the roundabout take the Compton exit and follow the road for 2.5 miles. At the roundabout take the second exit onto the A3100. Wey Court is on the right after 1 mile, immediately after the petrol station.



#### **Public Transport & Walking**





→ **10** mins

Train to **Farncombe Railway Station** then walk out a main entrance and walk down the path go right cross the road and first left walk down St John's to The Three bridges pub then turn left and the ground is 100 yards up the road.

#### **Admission**

Adults £8 OAP's/Students £5 Under 16's £1 Under 11 Free

#### **Programme**

£2.00

# Jersey Bulls

Ground - Springfield Stadium, Janvrin Road, St Helier, Jersey, JE2 4LF

Telephone:

Nickname(s) - The Bulls

**Founded - 2018** 

**Ground Capacity - 2,000 (450 Seated)** 

#### **Driving to the Ground**







From the M25 take Junction 12 from the north take the left fork onto the M3 and from the south take the first exit and join the M3 then take junction 13 for Southampton docks and merge onto the M27 and then continue onto the A31 and at the Palmerston roundabout in Bournemouth take the second exit to stay on the A31 then go straight on at the next one then first exit at the next onto the A349.

Go straight on at the next two roundabouts and then at the third take the third exit to keep on the A349 then at the lights take a right into Cabot Lane then left at the next set of lights into Broadstone Way and then at the mini roundabout take the first exit down Holes Bay Road cross the bridge and then first exit on the Bay Road (A350) then firt left and then third exit at the roundabout onto New Harbour Road and follow the signs for the ferry it will either be Condor or Jersey Ferries.

The ferry takes just over 4 hours so the early late boat to Jersey when you land at the end of the harbour road turn left and then first exit at the roundabout and merge onto the A1 and keep in the right lane at the roundabout take the second exit and at the Shipwright pub take a right into Cheapside and at the coffee should follow the one way left into Elizabeth Place and at the roundabout take the second exit into Rougin Bouge then second right into Mildave Road and at St Marks church take a right up St Marks Lane and then third left into Jarvin Road parking is around the stadium.

Ferries to Jersey are at 09.15 hrs Coming back on the Saturday then take the ferry to Portsmouth which is at 19.15 hrs

#### **Public Transport & Walking**







 $\rightarrow$  50 mins

Train to **Poole Railway Station** then walk down to the Old Library building and take the More 8 bus to Potters bar from their its walk down to the roundabout and go straight on and then take a right then walk straight on and at Condor Ferries take a left and take the boat to Jersey

When you land at the end of the harbour road turn left and then first exit at the roundabout and merge onto the A1 and keep in the right lane at the roundabout take the second exit and at the Shipwright pub take a right into Cheapside and at the coffee should follow the one way left into Elizabeth Place and at the roundabout take the second exit into Rougin Bouge

then second right into Mildave Road and at St Marks church take a right up St Marks Lane and then third left into Jarvin Road parking is around the stadium.

The alternative is taxi it will cost £10.00 and coming back on the Saturday then take the ferry to Portsmouth which is at 19.15 hrs

#### **Admission**

£8 for Adults, £5 for concessions £1 for children

#### **Programmes**

£2.00

# Kensington & Ealing Borough

Ground - Fetcham Grove Guildford Road Leatherhead KT22 9AS

Main Telephone No: 020 8547 3528 Founded – 2012 (AFC Hillgate) Capacity: 3,400 (Seated 200) Team Nickname: The Borough

#### **Ground Guide**

Leatherhead's ground is a perfect non-league venue — old rambling stands, a decent bar and hospitable fans. The main stand is a small covered affair with an old tin roof, steeped in history. Behind one goal is a covered terrace which sits on a hill. The club has a decent bar with an area to watch the game from outside whilst having a beer. You will also find the small shed club shop in this area.

#### **Driving to the Ground**



Leave the M25 at Junction 9. At the roundabout at the end of the slip road, take the second exit or from the North third exit which is sign posted A246 Cobham. At the next roundabout, take the first exit onto Kingston Road you will pass an Esso garage on the right and then a Shell garage on the left.

Immediately after the Shell garage, there is a give way sign and take the outside lane and follow the road round to the right. As you go down the hill, switch to the left hand lane and follow the road round a sharp left turn. After a Pumping Station (left hand side) the road bears round to the right. Take the first turning left (before Railway Bridge) and the entrance to the ground is approximately 50 metres on the left hand side. For the car park carry on down the road for a hundred yards and you can park free of charge in the Leisure Centre.



#### **Public Transport & Walking**





→ 12 mins

Train to **Leatherhead Railway Station** walk straight out across Kingston Road and into Station road follow it round after the bend take a right into Waterway Road then follow it down to a mini roundabout carry straight on before the rail bridge take a left the ground is on the left a few feet down the road just take the dirt path to the left the ground is in front of you.

#### Admission

£5 for Adults,

£2 for concessions

£1 for children or free if they come in with an Adult

#### **Programme**

£2.00

### Sandhurst Town

Ground -Sandhurst Memorial Park, Yorktown Road, Sandhurst, GU47 9BJ

**Telephone** - 01252 878768

**Founded** – 1910

Capacity: 1,100 (Seated 50)
Team Nickname: The Fizzers



#### **Driving to the Ground**



Take the M25 to Junction 12 and merge on to the M3 South and leave a junction 4 and take the first exit at the roundabout onto the A331 and take the second exit at the next roundabout and go straight on at the Blackwater roundabout and after just over a mile you will come to light with a Beefeater restaurant in front of you get in the left hand lane and then take a left and just past the Town hall pitches then take a left down the lane to the ground or park at the gardens and walk down the lane to the ground which 100 yards from the main road.

#### **Public Transport & Walking**





 $\rightarrow$  10 mins

Turn right out of **Sandhurst Railway Station** and walk down Yorktown Road past four pubs and some nice food at Papa Joes and the ground is on the right hand side and ground is 10 mins walk from station.

#### Admission

£5 for Adults.

£1 for concessions

£1 for children or free if they come in with an Adult

#### **Programmes**

£2.00

### **Tooting Bec**

Ground - Imperial Fields, Bishopford Road, Morden SM4 6BF

**Telephone** – 0208 6483248

**Founded** – 2004

Capacity: 4,000 (610 Seated)
Team Nickname: The Bec

#### **Driving to the Ground**



From the M25 exit at Junction 8 at Reigate Hill and coming anti clockwise take the third exit and from anti clockwise take the first exit at the roundabout and then follow the sign posts then take the A217 and follow dual carriageway all the way, going straight on at every exit until you reach the Rosehill roundabout there take the third exit which is Bishopford Road. Go do the road and a Texaco garage is situated opposite the main entrance to the stadium



#### **Public Transport & Walking**









Train to **Wimbledon Railway Station** then walk over to the Tram link to **Mitcham Station** with Imperial Fields a 5 mins walk you turn left on the road bridge station exit and keep walking up Bishopford Road the ground is on the left.

#### **Admission**

£5 for Adults, £3 for concessions £1 for children

#### **Programmes**

£2.00

## Walton & Hersham

Ground - Sports Ground, Stompond Lane, Walton-on-Thames, Surrey, KT12 1HF

**Telephone:** 01932 245263

Nickname(s) - The Swans or The Waltz

**Founded –** 1945

Ground Capacity - 2,000 (450 Seated)



PAM

#### **Driving to the Ground**



Leave the M25 at junction 10 and follow the signs for A3 and go onto the A3 and come off at the first junction the A245 exit toward Walton/ B365/ Esher/ A307 then at the roundabout, take the first exit onto A245 then take the first right onto Seven Hills Rd/B365 then continue to follow the B365.



PAM

Go through the first roundabout and at the second roundabout take the fourth exit onto Queens Road, then at the next one take the first exit onto Ashley Road and cross over the railway bridge and at the next roundabout take the third exit into Stompond Lane with the entrance to the ground on the right



#### **Public Transport & Walking**





→ **10** mins

Ten minute walk from **Walton-On-Thames Railway Station** and from the station was straight from the mail hall and walk past the Ashley Hotel up Ashley Park road for about 500 yards you will come to a roundabout take the first right and the ground is 100 yard down the road on the right.

For those who do not wish to walk then take the **London Buses 218, 455, 555** pass ground and it's a two minutes' walk from the bus stop to the ground leave from just outside the station.

#### Admission

£8 for Adults, £5 for concessions £1 for children

#### **Programmes**

£2.00

Plus: Dorking Wanderers Reserves



#### **Premier Division**

This is Step 5 League for the Rymans League Division One North and Evo Stick Division One Central Leagues

### **Brantham Athletic**

Ground - Brantham Leisure Centre New Village Brantham CO11 1RZ

**Telephone** – 01206 392506

**Founded** – 1887

Capacity: 1,200 (200 Seated)
Team Nickname: The Blue Imps



#### **Driving to the Ground**



Take the A12 from the North to Jane Pirie and turn left into Woodgate Road at the bottom of the road with the garage in front of you take a left and follow it to the roundabout there take the second exit and at the end take a right into Cattwade and follow the road right then take the first right at the village hall and the ground is on the left.

From the South take the A12 to Flatford turn off then turn right onto the B1070 and follow it to the roundabout there take the second exit and at the end take a right into Cattwade and follow the road right then take the first right at the village hall and the ground is on the left.

#### **Public Transport & Walking**





 $\rightarrow$  24 mins

Take the Greater Anglia train to **Manningtree Railway Station** and it's a 24 minute walk to the ground walk up the lane to the main road turn left and go up over the bridge and follow this road around the sharp curve to the right and turn right immediately before the Village

Hall. Follow this road around the sharp left hand turn and the Social Club and the car park are on the right.



#### Admission

£7 for Adults,

£3 for concessions

£1 for children or free if they come in with an Adult

#### **Programmes**

£1.50

# Ely City

Ground - The Unwin Ground Downham Road Ely CB6 2SH

Telephone: 01353 662035

**Founded** – 1885

Capacity: 1,500 (110 Seated)
Team Nickname: The Robins

#### **Driving to the Ground**



From the south take the M11 (A14) to Junction 37 and from the east A14 take then take a right then straight on at the first roundabout and then first exit at the next roundabout and go straight on at the next three roundabouts and continue on the A142 till Ely Station there take the first exit at the mini roundabout onto Angel Drove and straight on at the next three roundabouts and at the fourth take the first exit then take the first left and follow the lane to the ground.

From the North take the A10 to the outskirts of Ely and at McDonalds take the third exit at the roundabout and the entrance to the ground is first left and follow it to the ground.



#### **Public Transport & Walking**





 $\rightarrow$  22 mins

Take the Greater Anglia train to **Ely Railway Station** then it's a 22 minute walk to the ground. Walk up to the main road then take a left at the y junction tack a right up Back Hill then after a 100 yards take a left at Barton Square and take a right after the Prince Regent pub and walk along Silver Street then take a first left into Church Lane at the end turn right into St Marys then cross the road and take the first left into West Fen Road it later becomes Downham Road go through two roundabouts and at the Y junction take a left and walk past the tennis courts the ground is in front of you.

#### **Admission**

£7 for Adults.

£3 for concessions

£1 for children or free if they come in with an Adult

#### **Programmes**

£1.50

### FC Clacton

Ground - The Rush Green Bowl Rush Green Road Clacton-on-Sea Essex CO16 7BQ

**Telephone** – 07581 056174

Founded – 1897 (Old Clactonians FC)

Capacity: 3,000 (200 Seated)
Team Nickname: The Seasiders



#### **Driving to the Ground**



From the North take the A12 till just outside Colchester there join the A120 from South use the A120 then take the slip road for the A133 go straight on at the first roundabout and the third exit at the next and at the St. Osyth roundabout take the third exit onto St. Osyth Road which becomes Little Clacton Road and at the bottom take the left exit onto St Johns Road and at the mini roundabout beside the fish shop take the second exit go straight on at the next two roundabouts at the lights at Close Lane crossroads take a right into Rush Green Road go straight on at the mini roundabout and the ground is on the right and ther is ample parking.

#### **Public Transport & Walking**











 $\rightarrow$  12 mins

Trains to **Clacton Railway Station** are at 34 minutes past the hour. Cross the Road walk down the Groves take the first right and then right again cross the road and take the first left into Merideth Road at the end then take a left and then right into St Osyth Road past Clacton citadel and across from the Bryns garage take either the **First in Essex 5 bus** to Coppins Green take a left into Rush Green Road and the ground is across the road a further eight minutes away.





 $\rightarrow$  3 mins





 $\rightarrow$  12 mins

For midweek games you have to get the train to **Thorpe-le-Soken Railway Station** walk over and take the **First Bus in Essex 3 bus** to Clacton, opposite Coppins Green on St. Osyth Road from there you turn left and the ground is 9 minutes down the right going home walk down to the railway station and take the train home.

#### **Admission**

£7 for Adults,

£3 for concessions

£1 for children or free if they come in with an Adult

#### **Programmes**

£1.50

# Godmanchester Rovers

Ground - Bearscroft Lane Godmanchester PE29 2LQ

**Telephone**: 0795 036 7417

**Founded** – 1911

Capacity: 2,000 (100 Seated)
Team Nickname: The Goody

#### **Driving to the Ground**



From the north and South take the A14 take the first exit at the roundabout from the South or third exit from the North onto the A1198 go straight on at the first roundabout and the entrance to the ground is just 50 yards on the left.



#### **Public Transport & Walking**





→ 3 mins





→ 4 mins

Train to **Huntingdon Railway Station** then walk out on to Brampton Road turn right and walk down to St John Road then turn left and cross the road and take the **Whippet 478 bus** from the Bus Station Stop 3 to London Road walk back cross the road and take the first left watch this is a busy road for midweek games take a taxi from Huntingdon Station.

#### Admission

£6 for Adults.

£3 for concessions

£1 for children or free if they come in with an Adult

#### **Programmes**

£1.50

### Gorleston

Ground - Emerald Park Woodfarm Lane Gorleston NR31 9AG

**Telephone**: 01493 602802

**Founded** – 1884

**Capacity:** 2,000 (200 Seated)

Team Nickname: The Greens or Cards



#### **Driving to the Ground**



From the North take the A47 to Great Yarmouth and then through Goreleston on Sea and at the Lowestoft Road Roundabout take the third exit onto Beaufort Way and go straight on a

the next then first right into Woodfarm Lane then first left to keep on the lane and the ground is on the left after 400 yards.

From the South take the A12, A14 to junction 51 and take the A140 to Diss and at the Scole roundabout take the second exit onto the A143 to the Bradwell roundabout there take the third exit and straight on at the next three roundabouts and just before the fourth takea left and then right onto Woodfarm Road the ground is on the right after 400 yards

#### **Public Transport & Walking**











→ 5 mins

Train to **Great Yarmouth Railway Station** then walk up to the main road and turn right walk over the bridge straight on at the roundabout then take the second right down King Street till you come to the town Hall on the corner of Regents Street there take the **First Suffolk and Norfolk bus X11** to the Bus Shelter A outside the hospital then take the path across the park to Woodfam Lane there take a right





 $\rightarrow$  5 mins

The Alternative is to take the **First Suffolk and Norfolk 8 bus** to the corner of Brasnose Avenue and Girton Road from the Town Hall in Great Yarmouth then take a left into Girton Road and at the end take a left into Gorleston Lane then its first left into Woodfarm Lane the ground is on the left.

#### Admission

£7 for Adults.

£3 for concessions

£1 for children or free if they come in with an Adult

#### **Programmes**

£1.50

# Hadleigh United

Ground - Millfield Ground, Tinkers Lane (Off Duke Street), Hadleigh, IP7 5NG

**Telephone**: 01473 822165

**Founded** – 1892

Capacity: 3,000 (250 Seated)
Team Nickname: The Brettsiders

#### **Driving to the Ground**



From the North take A10, A134, A1088 and B1115 to Hadleigh just past the George Pub then take a right into Duke Street to just before the white house there take a left for the

Millford Sports ground and will take you the grounds car park where there is ample parking for the crowd

From the South Follow A12 to B1070 there take the exit towards Flatford/Raydon/Holton Saint Mary onto the B1070 to Hadleigh and just before the George Pub take a left into Duke Street to just before the white house there take a left for the Millford Sports ground and will take you the grounds car park where there is ample parking for the crowd



#### **Public Transport & Walking**





→ 3 mins





→ 4 mins

Train to **Ipswich Railway Station** walk out to Stop R2 and take the **Beestones 91** to Sydney Brown Court on Magdalen Road then walk to the end of the road and turn left on to Hadleigh High Street turn into Duke Street (right next to Library), continue on approx. 150 metres and take left turn into narrow lane immediately after going over small bridge, continue to end of the lane where you will find entrance to the club.



The stand

#### Admission

£7 for Adults, £3 for concessions

£1 for children or free if they come in with an Adult

#### **Programmes**

£1.50

### **Haverhill Rovers**

Ground-The New Croft Chalkestone Way Haverhill CB9 0LD

Telephone: 01440 702137

**Founded** – 1886

Capacity: 3,000 (200 Seated)
Team Nickname: The Rovers

#### Driving to the Ground



From the north take the A10 to New River Bank in Littleport then take the Branch Bank and Queen Adelaide Way to Stuntney Causeway/A142 in Ely and continue to Newmarket Victoria Tower roundabout then take the third exit onto the High Street (A1304) and at the Shell Garage take a left onto Dullingham Road (B1061) and at the end turn right onto the A143 then in Haverhill take a left for Eaton Tower Park the ground is on the left about 300 yards with ample parking



The New Stand

From the South take the A12 to Chelmsford then the A130 on the Essex Regiment Way to Chatham Green Roundabout there take the third exit onto the A143 then meege onto the A120 for Stanstead Airport then after about three miles Take the B1417 exit towards B1256 for Felsted/Stebbing and at the roundabout take the third exit onto the B1417 then do a left

and first right at the Palms continue to Great Barfield there at the Coop take the first right onto the B1057 and follow the signs for V1057 to Haverhill then take a left onto the A143 to the Cricket club there turn right into Manor Road and at the end take a left and first right and first left and the ground is 100 yards on the right.

#### **Public Transport & Walking**





→ 3 mins



13 or 13A



Train to **Cambridge Railway Station** then take the **Stagecoach East 13 or 13A bus** to Millfied Road and Wratting Road walk down take the first right down Chalkestone Way they ground is 100 yards on the left

#### Admission

£7 for Adults.

£3 for concessions

£1 for children or free if they come in with an Adult

#### **Programmes**

£1.50

# Kirkley & Pakefield

Ground - Walmer Road, Kirkley, NR33 7LE

**Telephone** – 01502 513549

Founded – 1975 Merged in 2007 with Pakefield FC)

Capacity: 2,000 (150 Seated)
Team Nickname: The Royals



#### **Driving to the Ground**



From the South take the A12 to outside Ipswich there take the A14 by take the third exit at the roundabout and at junction 58 take the slip road for Lowestoft and the A12/A1156 and take the first exit at the roundabout onto the A12 and take this to the Bloodmor roundabout in Pakefield then take the second left after the Coop into Walmer Road till you get to the cricket ground then take a left for the football ground it is on the left where there is ample parking.

From the North take the A47 past Norwich and then take the slip road for Lowestoft A143 till St Mary's roundabout Gillingham there take the second exit onto the A146 till the Crown roundabout as you enter Carlton Colville take the fourth exit and then first exit at the next roundabout onto the A1145 at the fire roundabout take the third exit past the fire station onto Stadbrooke Road and at just past Mr Chips takea left and then first right into Walmer Road till you get to the cricket ground then take a left for the football ground it is on the left where there is ample parking.

#### **Public Transport & Walking**









→ 6 mins

Train to **Lowestoft Railway Station** then walk out of the station onto Denmark Road turn left onto London Road and walk 300 yards and take the first left after Thomas Cook into Gordon Street and walk 200 yards to the Bus Station Stance 2 and take the **First in Suffolk & Norfolk 99** to the Carlton on Carlton Road turn right down The Avenue then take the first left down Acton Road and then turn right into Walmer Road then walk up to the end of the cricket ground then take a left and walk up the lane and the ground is in front of you

The bus is back at 17.14 from The Avenue to Lowestoft Railway Station



#### **Admission**

£6 for Adults,

£3 for concessions

£1 for children or free if they come in with an Adult

#### **Programmes**

£1.50

# Long Melford

Ground - Stoneylands Stadium, New Road, Long Melford, CO10 9JY

**Telephone** - 01787 312187

Founded - 2004

Capacity: 4,000 (610 Seated)
Team Nickname: The Villagers

#### **Driving to the Ground**



From the South take the A12 to junction 25 then take the second exit at the roundabout onto the North Road in Marks Tey and at the end take a left onto the A1124 and follow this road to Sudbury then go straight on at kings roundabout onto Kings Street then take a right onto the A131 for Bury St. Edmunds then at Ballycombe roundabout take the first exit onto the B1064 and follow it to Long Melford and park at the Saddlery on Little St Marys then walk up and turn left into Liston Lane turn right and New Road will be straight ahead of you. Stoneylands can then be found on your right.



From the North take the A10 to Tottenhill roundabout then take the first exit onto the A134 then at Wittington roundabout take the second exit take the B1112 to Brandon then take a right onto the A1065 then do a left and right and continue on this road for about 25 miles then join the A134 at the roundabout and take the sign for Bury St Edmunds and then continue and then merge onto the A14 then take the A134 slip road for Bury St Edmunds and at the roundabout take the third exit and second at the next roundabout onto the A134 and continue for just over 10 miles then take the sign for Clare A1092 and follow it to Long

Melford and park at the Saddlery on Little St Marys then walk up and turn left into Liston Lane turn right and New Road will be straight ahead of you. Stoneylands can then be found on your right.

#### **Public Transport/Walking**





 $\rightarrow$  1 mins



753 or



236



→ 6 mins

Train to **Sudbury Railway Station** and then take the **Chambers bus 753** from Stand F or **Beestons 236** from Stand 2 in the Bus Station which is a two minute walk from the station every 30 mins or more frequently. The ground is (Signposted 'Sports Ground) from the main street (Little St. Marys/Hall Street) at the southern end of Long Melford. Take either Liston Lane or St Catherine's Road (on left if approaching from Sudbury - or right if approaching from Bury St. Edmunds station HC Chalmers bus 753 direction.

At the bottom of either of these roads turn right and New Road will be straight ahead of you. Stoneylands can then be found on your right.

#### **Admission**

£5 for Adults,

£2 for concessions

£1 for children or free if they come in with an Adult

#### **Programmes**

£1.50

# Mildenhall Town

Ground - Recreation Way Mildenhall IP28 7HG

Telephone: 01638 713449

Founded: 1898 Nickname: The Hall

Capacity: 2,000 (100 Seated)

#### **Driving to the Ground**



North

Take the M1/A1take the slip road for Huntingdon and the A14 and leave at Junction 14 and at the roundabout take the third exit and at the next take the first exit and then the second exit at the next onto the A1198 and then at the next take the first exit onto the A428 and join the A14 Newmarket By-pass and at the roundabout take the first exit for Bury St Edmunds and go straight on at the next roundabout and continue to the war memorial and take the left fork for the bus station then take the second right into Recreation Way the ground is at the end it's a straight walk down.



#### South South

Take the M11 to Bury St Edmunds by take the slip road for Newmarket A11 then onto the A14 Newmarket By-pass and at the roundabout take the first exit for Bury St Edmunds and go straight on at the next roundabout and continue to the war memorial and take the left fork for the bus station then take the second right into Recreation Way the ground is at the end it's a straight walk down.

#### **Public Transport & Walking**



Train to Bury St Edmunds walk across the road and take the Mulleys Bus 355 or Stephensons in Essex 16 to Mildenhall Bus Station in King Street come out of the stance and take a left and walk down Recreation Way the ground is at the end it's a straight walk down.

#### **Admission**

£7 for Adults,

£3 for concessions

£1 for children or free if they come in with an Adult

#### **Programmes**

£1.50

## Newmarket Town

Ground - Cricket Field Road Newmarket CB8 8BG

**Telephone**: 01638 663637

**Founded** – 1877

**Capacity:** 2,700 (150 Seated)

Team Nickname: The Jockeys



The new pitch and pavilion

#### **Driving to the Ground**



From the north take the A10 to New River Bank in Littleport then take the Branch Bank and Queen Adelaide Way to Stuntney Causeway/A142 in Ely and continue to Newmarket Victoria Tower roundabout there take the second exit and take it to the New Wellington Pub there take a right onto New Cheveley Rd/B1103 then second right into New Cricket Road and the ground is on the left.

From the South Take the M11 then A11 to just outside Newmarket and then take the slip road for the A1304 and go straight on at the Hospital roundabout continue up the High Street and then take a right just past Tattersalls for Ashley A134 and continue up the Avenue and after 600 yards turn left into New Cricket Road and the ground is on the left.

#### **Public Transport & Walking**





→ 20 mins

Train to **Newmarket Railway Station** then walk along green Road to the end then take a right walk over the railway bridge then follow the road round then take the first left into Cricket Field Road the ground is 20 yards on the left.

#### **Admission**

£7 for Adults,

£3 for concessions

£1 for children or free if they come in with an Adult

#### **Programmes**

£1.50

## Norwich United

Ground - Plantation Park Blofield Norwich NR13 4PL

**Telephone**: 01603 716963

Founded: 1903

Nickname: The Planters Capacity: 2,000 (100 Seated)

#### **Driving to the Ground**



Take the M25 to Junction 28 then at the roundabout take the third exit onto the A12 and then at Chelmsford take the bypass and then re-join the A12 and take it to Ipswich then join the A14 and take it to Needham Market and then take third exit at the roundabout and join the A140.



Go straight on at the next four roundabouts and then at the fifth take the fourth exit onto the A47 and go straight on at the next roundabout and then take the Blonfield exit and then into Shack Lane and then first right into Woodbastick Road than first left into Plantation Road and the entrance to the ground is on the right with some car parking behind the enclosure



Take the A1 to Little Stuckley junction and then take the A14 and before it joins the M11 take the fork for the A14 and leave at Junction 14 and take the Cambridge By-pass A11 and at Cambridge West Roundabout take the third exit onto the London Road and straight on at the next roundabout to take the Thetford By-pass and straight on at the next four roundabouts and at the fifth roundabout then take the fifth exit onto the A47 and go straight on at the next roundabout and then take the Blonfield exit and then into Shack Lane and then first right into Woodbastick Road than first left into Plantation Road and the entrance to the ground is on the right with some car parking behind the enclosure.



New dressing rooms

#### **Public Transport & Walking**











→ 7 mins

Train to **Norwich Railway Station** then walk over to Thorpe Road and take the **First Bus Norfolk and Suffolk 15 bus** to the surgery in Blofield and walk up the road cross the bridge and the entrance is on the right and its a few yards from the ground.

#### **Admission**

£8 for Adults,

£5 for concessions

£1 for children or free if they come in with an Adult

#### **Programmes**

£1.00

# **Stanway Rovers**

Ground - The Hawthorns, New Farm Road, Colchester, CO3 0PG

Telephone: 01206 578187

**Founded** – 1956

Capacity: 1,500 (100 Seated)
Team Nickname: The Rovers

#### **Driving to the Ground**



Take the A12 to Junction 12 then take the third exit at the roundabout on to the A1124 and second exit at the next roundabout then take a right at the minie roundabout then left at the

next mini roundabout then first left into New Farm Road after the crossing the ground is 200 yards on the left.



#### **Public Transport & Walking**







Train to **Colchester Railway Station** walk over to Stand F and take the **First in Essex 65 bus** then walk up to the farm building and walk up the lane to the ground.

#### **Admission**

£6 for Adults.

£3 for concessions

£1 for children or free if they come in with an Adult

#### **Programmes**

£1.50

# **Stowmarket Town**

Ground - Greens Meadow Ground Bury Road, Stowmarket, IP14 1JQ

**Telephone** - 01449 612533

Founded – 1885 (Stowmarket FC) Capacity: 4,000 (610 Seated) Team Nickname: The Old Gold

#### **Ground Guide**

The majority of the facilities are on the west side of the ground with an all-seater stand level with the half-way line on this side. This stand consists of half a dozen rows of metal benches with chair cushions at the back of the stand to be put over the metal surfaces for anyone wanting to sit on these. Close to this is a covered standing area which is adjoined to a pretty

decent clubhouse. This section is populated with chairs and benches in both the covered area and out in the open.



The remainder of the ground is uncovered standing although there is not a great deal of room round the other three sides of the stadium. There is a concrete walkway behind the goal at the northern end along with some high fencing to catch wayward balls. On the east side of the pitch is the team dugouts.

#### **Driving to the Ground**



From the south take the M11, A11 and take exit 49 from A14 and at the roundabout take the second exit onto the A1308 and at the next roundabout take the first exit and the ground is on the right after less than 100 yards where there is ample parking

From the North take the A1 to Huntingdon then take the A14 and take exit 49 from A14 and at the roundabout take the second exit onto the A1308 and at the next roundabout take the first exit and the ground is on the right after less than 100 yards where there is ample parking

#### **Public Transport/Walking**





 $\rightarrow$  13 mins

Train to **Stowmarket Railway Station** then walk up the Station Lane onto Station Road and follow it to the cross there turn right and walk up the Bury Road and straight on at the roundabout there is a car park on the right in front of the ground take the road up to the ground it's a 13 minute walk.

#### Admission

£6 for Adults.

£2 for concessions

£1 for children or free if they come in with an Adult

#### **Programmes**

£1.50

# Swaffham Town

Ground - The Pavilion Shoemakers Lane Swaffham PE37 7NS

**Telephone**: 01760 722700

**Founded** – 1892

Capacity: 2,000 (50 Seated)
Team Nickname: The Pedlars



#### **Driving to the Ground**



From the South take the A11 to just outside Thetford then take the first exit onto the A134 for Kings Lynn and at the next roundabout at Mundford take the third exit onto the A1065 and go straight on at the next roundabout and continue into the Village and then take a left for the Water Gardens and at the end of the road take a right into Cley Road then take second left for the cricket ground and football ground the football ground is just past the cricket ground on the right with plenty of parking.

From the North take the A14 till it becomes the M11 then take the left lane and follow the signs for the A14 and at Junction 38 take the A11 Newmarket By-pass and join the A11till just outside Thetford then take the first exit onto the A134 for Kings Lynn and at the next roundabout at Mundford take the third exit onto the A1065 and go straight on at the next roundabout and continue into the Village and then take a left for the Water Gardens and at the end of the road take a right into Cley Road then take second left for the cricket ground and football ground the football ground is just past the cricket ground on the right with plenty of parking.

#### **Public Transport & Walking**











 $\rightarrow$  5 mins

Train to **Kings Lynn Railway Station** then take the **First Bus in Suffolk & Norfolk 1 bus** to the Kings Arms on Market Place pass the Red Lion pub and cross the road and take first right at the roundabout and walk down and take the right fork into Shoemakers Lane the ground is on the right just off the Lane



#### **Admission**

£5 for Adults,

£2 for concessions

£1 for children or free if they come in with an Adult

#### **Programmes**

£1.50

# **Thetford Town**

Ground - Mundford Road Thetford IP24 1NB

**Telephone**: 01842 766120

**Founded** – 1883

Capacity: 2,000 (110 Seated)
Team Nickname: The Brecklander

#### **Driving to the Ground**



From the North take the A1 to Huntingdon and then join the A14 and as it becomes the M11 take the slip road for Cambridge take this road to outside Newmarket then take the A11 for

Norwich and at the five ways roundabout take the third exit to keep on the A11 go straight on at the next two roundabouts and at the third take the third exit the ground is on the left after about a mile.

From the South take the A11 to Thetford roundabout then take the third exit at the roundabout the ground is on the left after about a mile.



#### **Public Transport & Walking**





 $\rightarrow$  5 mins

Train to **Thetford Railway Station** and then a 5 minute walk to the ground walk up Station Lane and then take a right into Mundford Road the ground is 50 yards down on the left behind the trees.

#### Admission

£6 for Adults.

£3 for concessions

£1 for children or free if they come in with an Adult

#### **Programmes**

£1.50

# Walsham-le-Willows

Ground - The Meadow, Summer Road Walsham Le Willows, IP31 3AH

**Telephone**: 01359 259298

**Founded** – 1890

Capacity: 2,000 (1000 Seated)
Team Nickname: The Willows

#### **Driving to the Ground**



From the South and North take the M11 and then join the A11 slip road for Norwich then join the A14 at Newmarket then at junction 43 take the sign for A134 Bury St Edmunds take the first exit at the roundabout and then third at the next and take the third exit at the next two roundabouts onto Walsham Road which then becomes Ixworth Road and as you enter the village at the blue boar crossroads take a right into Summer Road the ground is on the left after 400 yards.



#### **Public Transport & Walking**









→ 6 mins

Train to **Bury St Edmunds Railway Station** then walk out of the station and take the **Simmonds 304 bus** to Stanton Memorial and then take the **Simmonds 338 bus** to the Six Bells Pub on The Street walk a few yards cross the road and take a slight right and walk up Summer Road the ground is on the left and is the cricket ground in the summer.

#### Admission

£7 for Adults,

£3 for concessions

£1 for children or free if they come in with an Adult

#### **Programmes**

£1.50

# Whitton United

Ground - King George V Playing Field, Old Norwich Road, Ipswich, IP1 6LE

**Telephone** – 01473 464030

**Founded** – 1926

Capacity: 1,100 (60 Seated)
Team Nickname: The Greens

#### **Driving to the Ground**



From the South and North take the M11 to Stanstead Airport then take the sign for the A120 and take it to Marks Tey and the join the A12 then merge onto the A14 and at junction 53 leave for Ipswich and go straight on at the roundabout onto Bury Road then go straight on at the next you will pass the ground and then take a left into Old Norwich Road and the entrance to the ground is a hundred yards on the left and there is plenty of parking.



#### **Public Transport & Walking**









→ 5 mins

Train to **Ipswich Railway Station** then walk out of the station and across the road and take the **Ipswich 13 Bus** to the Bus station and walk over to Stand M and take the **Ipswich Bus 8** to Shakespeare Road then walk a few yards and take the path on the left to Old Norwich Road and at the end of the path take a left cross the road and the ground is on the right after 200 yards.

#### Admission

£5 for Adults,

£3 for concessions

£1 for children or free if they come in with an Adult

#### **Programmes**

£1.50

# Woodbridge Town

Ground - Notcutts Park, Fynn Road, Woodbridge, IP12 4DA

Telephone - 01394 385308

**Founded** – 2004

Capacity: 3,000 (60 Seated)

**Team Nickname:** The Woodpeckers



#### **Driving to the Ground**



From the South and North take the M11 to Stanstead Airport then take the sign for the A120 and take it to Marks Tey and the join the A12 then merge onto the A14 and take it to junction 58 and take the slip road for Lowestoft A1156.

Tehn take the first exit at the roundabout onto the A12 follow the signs for the A12 through four roundabouts and at the fifth take the second exit onto Woodbridge Road and then go straight on at the mini roundabout and at the Duke of York pub take a left then then first left then first left into Fynn road and the ground is at the bottom of the road.

#### **Public Transport & Walking**







 $\rightarrow$  6 mins

Take the train to **Ipswich Railway Station** then walk out and across the Road crosss the bridge take the first left and opposite take the **Ipswich 800 Bus** to the Duke of York pub in

Woodbridge and take a left into Seckford Hall Road. Turn left into Fynn Road (there is a small sign pointing to Woodbridge FC at this junction). Follow the road and Notcutts Park is at the end.





 $\rightarrow$  18 mins

Take the train to **Woodbridge Railway Station** then walk out to Station Road and turn left and walk up to the Duke of York pub in Woodbridge and take a left into Seckford Hall Road. Turn left into Fynn Road (there is a small sign pointing to Woodbridge FC at this junction). Follow the road and Notcutts Park is at the end.

#### Admission

£5 for Adults,

£2 for concessions

£1 for children or free if they come in with an Adult

#### **Programmes**

£1.50

# Wroxham

Ground - Trafford Park Skinners Lane Wroxham Norfolk NR12 8SJ

**Telephone**: (01603) 783538 **Nickname**: The Yachtsman

Founded: 1892

**Ground Capacity: 2000 (250 Seated)** 

#### **Driving to the Ground**



North

Take the A1 to Newark on Trent and then take sign for Sleaford/ Newark/ Lincoln then at the roundabout, take the 3rd exit onto A17 and go straight on through four roundabouts at the fifth take the third exit staying on the A17 and go straight on at the next four roundabouts then at the fifth and sixth roundabouts take the second exit go past Kings Lynn and straight on at the next five roundabouts (Worse than Milton Keynes) and onto the A47 and stay on this till Norwich. Then take the exit for the A1074 for Norwich/ Cromer/ A140 then at the roundabout take the second exit for Cromer/ Norwich Airport/ A140 then after three miles having gone through one roundabout at this roundabout take the first exit.



Continue on the A140 for the next two miles then at Europear continue straight on following the signs for A47 Great Yarmouth then at the second roundabout take the first exit onto A1151 and go through the next three roundabouts and continue on the road till you reach Wroxham there is a sign for the ground so take a left Into Skinners Lane and the ground is at the bottom



#### South

From the M11 Junction 27, exit onto M11 toward Stansted Airport/ Cambridge/ Harlow and follow the A11 toward Thetford/ Norwich follow it into Norwich then at Daniel Wood take the first exit at the roundabout onto the A140 and join the Northern bypass and follow the A140 to Norwich Community Hospital.

Continue on the A140 for the next two miles then at Europear continue straight on following the signs for A47 Great Yarmouth then at the second roundabout take the first exit onto A1151 and go through the next three roundabouts and continue on the road till you reach

Wroxham there is a sign for the ground so take a left Into Skinners Lane and the ground is at the bottom

#### **Public Transport & Walking**











 $\rightarrow$  6 mins

Train to **Norwich Railway Station** then walk out of the station and take a left and walk up Price of Wales Road to the crossroad there take a right into Upper Kings Street, continue into Tombland and at stop CL take the **First in Norfolk and Suffolk 12 bus** and get off at Park Road in Wroxham walk back a few yards and take a right into Castle Street walk over the railway bridge and at the bend in the road take a left down Skinners Lane the ground is at the bottom.









 $\rightarrow$  6 mins

For the unfit take the **First in Norfolk and Suffolk 26a bus** from the station and get off at the castle cross the road and then at stop CD take the **First in Norfolk and Suffolk 12 bus** to Park Road.

#### Admission

£8 for Adults,

£1 for concessions and under 12's free

#### **Programme**

£2.00



#### **Division One North**

Promotion to Eastern Counties Premier Division

# **Cornard United**

Ground - Blackhouse Lane Great Cornard CO10 0NL

**Telephone**: 01206 791888

**Founded** – 1964

Capacity: 2,000 (250 Seated)
Team Nickname: The Ards

#### **Driving Directions**



Take the M11 to Junction 8, take the A120 exit to Stansted Airport/ Colchester/ Bishop Stortford (First exit from the North or third exit from the South) then at the next roundabout take the third exit Colchester/ A120 then go through one roundabout and at Braintree take the third exit at the roundabout onto the A120 and travel to just after Coggeshall take a left for Earls Colne/ B1024 then at the roundabout take the second exit onto Upper Holt then cross over the river bridge and take the second left into Burgess Road and follow this road to Bures Railway Station.

There turn right into Station Road. Follow the road past the The Bures Swan pub and at the T Junction turn left and follow it to the Church left follow the road left into church Square and continue up this road for just under 4 miles then take a right into Blackhorse Lane the ground is on the left about 400yards with parking as the lane is very narrow.



#### **Public Transport & Walking**







→ 6 mins

Train to Colchester Railway Station then take the H.C. Chambers & Son Bus 754 bus from Stance E to Wyatts Road Great Conrad then a seven minute walk to the ground you walk for about 200 yards then turn right down Blackhorse Lane the ground is on the right. bus back from Wyatts Lane at 17.30hrs.

#### Admission

£5 for Adults.

£2 for concessions

£1 for children or free if they come in with an Adult

#### **Programmes**

£1.50

# Debenham Leisure

Ground - Debenham Leisure Centre, Gracechurch Road, Debenham IP14 6BL

**Telephone**: 01728 861101

Founded – 1991 (Debnham Angels FC)

Capacity: 1,000 (60 Seated) Team Nickname: The Hornets



#### Driving to the Ground

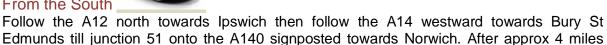


#### From the North

Follow the A140 south towards Ipswich for approximately 4 miles before the A14 junction turn left towards Mickfield and follow the road into Debenham turning left into Gracechurch Street with the Leisure Centre is approx. 1 mile on the right hand side.

Alternatively follow the A12 south towards Ipswich and turn off onto the A1120 at Yoxford. Then follow the A1120 for about 10 miles before turning right onto the B1077 into Debenham and follow the road through the village and Gracechurch Street is to the left and the ground is one mile, on the left hand side.

#### From the South



turn right towards Mickfield and follow the road into Debenham turning left into Gracechurch Street. Debenham Leisure Centre is approx 1 mile on the right hand side.

#### **Public Transport & Walking**











 $\rightarrow$  3 mins

Train to **Ipswich Railway Station** then walk over the road and take the **Beestons 91 bus** to the Old Cattle Market Bus Station to Stand F and from Stop K take the **Galloway Bus 116 bus** to Henry Street then walk down to Debenham High School in Gracechurch Road and a three minute walk to the ground.

#### Admission

£5 for Adults.

£2 for concessions

£1 for children or free if they come in with an Adult

#### **Programmes**

£1.50

# **Diss Town**

Ground - Brewers Green Lane, Diss, IP22 4QP

**Telephone** – 01379 651223

**Founded** – 1888

Capacity: 3,000 (200 Seated)
Team Nickname: The Tangerines

#### **Driving to the Ground**



From the South take the M11 and continue on the before joining the A14 and from the North take the A14 then take the Newmarket By-pass and join the A11 at junction 38 and keep on the A11 till Five ways roundabout then take the third exit and take the London Road and go straight on at the next two roundabouts then at the third take the third exit onto Munford Road A1066 straight on at the first roundabout and at the second roundabout take the first exit then take the first left after passing Roydon Village Hall into Old High Road then take second left into Brewers Lane and the ground is 100 yards on the right.



#### **Public Transport & Walking**





 $\rightarrow$  20 mins

Train to **Diss Railway Station** then walk up to the main road turn right at the petrol station and walk up past Tesco on your left You need to continue on the Victoria (A1066), as you exit Diss, before turning right into Croft Lane about 50 yards after the roundabout. Continue to the T junction at the end of Croft Lane, and turn left into Roydon Road. Continue along Roydon Road, and Brewers Green Lane is the second turning on the right. Continue along Brewers Green lane for approx. 200 yards, and the ground is on the right hand side. This takes 20 minutes to walk



#### Admission

£7 for Adults,

£3 for concessions

£1 for children or free if they come in with an Adult

#### **Programmes**

£1.50

# **Downham Town**

Ground - Memorial Playing Field Lynn Road Downham Market PE38 9QE

**Telephone** – 01366 383649

**Founded** – 1881

Capacity: 1,500 (110 Seated)
Team Nickname: The Town



The Stand

#### **Driving to the Ground**



From the South take the M11 and continue on the before joining the A14 and from the North take the A14 then take the Newmarket By-pass and leave at junction 37 for Ely and take a left onto the A142 and follow the A142 through five roundabouts and take a left before you get into Ely onto Queen Adelaide Road beside the Ouse River and at the end take a right and then a left then at the roundabout take the second exit and join the A10 at the next roundabout take the first exit onto A1122 then take the first right into London Road and the Memorial ground is on the left after just over a mile with ample parking.

#### **Public Transport & Walking**





 $\rightarrow$  23 mins

Train to **Downham Market Rail Station** then it's a 23 minute walk to the ground. Come out of the main entrance and walk straight up Bridge Street then at the t-Junction turn left into High Street then walk straight on at the roundabout then carry on to the end of the High street then take a left into Lynn Road and the ground is 400 yards on the left at the back of the Cricket Ground so just walk up the lane at the side of the cricket ground.

#### Admission

£4 for Adults,

£2 for concessions

£1 for children or free if they come in with an Adult

#### **Programmes**

£1.00

# **Fakenham Town**

**Ground** – Clipbush Park Clipbush Lane Fakenham NR21 8SW

**Telephone** – 01328 851735

**Founded** – 1884

Capacity: 2,000 (100 Seated)
Team Nickname: The Ghosts



#### **Driving to the Ground**



Follow A148 from Kings Lynn towards Cromer. On approaching Fakenham, you will come to a roundabout, where the A148 and the A1065 join and take the first exit, continuing on the A148, towards Cromer and continue to the next roundabout, and take the third exit into

Clipbush Lane. Continue to the next roundabout, and the entrance to the ground is the first exit, and is well signposted.



From the North take the train to **Kings Lynn Railway Station** then walk over to the Bus Station and take from Stop F the **Lynx 49 bus** to Oak Street in Fakenham wait a few minutes then take the **Sanders 9 bus** to the last stop at the turn then walk up to the roundabout then turn left and the ground is on the left.



From the South take train to **Norwich Railway Station** then take **First in Norfolk and Suffolk 5A bus** to Castle Meadows cross the road and then take the **First in Norfolk and Suffolk X29 bus** to Gwyn Crescent in Fakenham from there walk up to the roundabout then walk straight up the ground is on the right at the next roundabout.

#### **Admission**

£6 for Adults,

£3 for concessions

£1 for children or free if they come in with an Adult

#### **Programmes**

£1.50

# Framlingham Town

Ground - Badingham Road, Framlingham, Woodbridge, IP13 9HS

**Telephone** - 01728 724038

**Founded** – 1887

Capacity: 1,000 (60 Seated)
Team Nickname: The Castlemen

#### **Driving to the Ground**



Take the A12 from South and take the exit for B1078 and take a left or form North take a right at the end of the slip road and go straight on at the first roundabout onto the B1116 till you get to Framlington then take a right onto Fairfield Road at the end take a right into Fore Street for 400 yards the entrance to the Sports ground is on the right and there is a small parking area.



The new Stand

#### **Public Transport**





→ 3 mins









#### → 11 mins

Train to **Ipswich Railway Station** then come out of the main entrance and cross the road and at Station Bridge take the **Ipswich 4 Bus** to the Cattle Market Stop f and then take the **Galloway European 119 Bus** for Framlingham from Stop Land alight at outside Simpsons in Bridge Street then walk straight to the bottom of Market hill then take a left into Church Street and then second right into Castle Street and at the bottom take a left and at the Scout hall, then take the path when then goes left for the football club.

#### Admission

£5 for Adults.

£2 for concessions

£1 for children or free if they come in with an Adult

#### **Programmes**

£1.50

# Great Yarmouth Town

Ground - The Wellesley Sandown Road Great Yarmouth NR30 1EY

**Telephone**: 01493 855443

**Founded** – 1897

**Capacity:** 4,000 (500 Seated)

Team Nickname: The Bloaters

#### **Driving to the Ground**



From the North take the A47 to Great Yarmouth and then at the Bure roundabout go straight on and join the A149 and straight on the next roundabout into Fullers Hill then take the first left into Northgate Road then at the mini roundabout then take the second exit into Kitchener's Road the ground is 200 yards on the right



From the South take the A12, A14 to junction 51 and take the A140 to Norwich and then join the A47 and follow the signs for Great Yarmouth and follow the directions for the North.



#### **Public Transport & Walking**





→ 18 mins

Train to **Great Yarmouth Railway Station** walk out up to the main road then take a right then take a left at the roundabout onto North Quay walk up to the White Swan and cross the road and take a right walk down Rampant Road and walk to the end then take a left into Northgate walk up to the Coach & Horses and at the roundabout take a right into Kitchener Road then just before Willow Tree Lodge take a left and follow the road round to the ground this takes around 18 minutes

#### **Admission**

£5 for Adults, £2 for concessions £1 for children or free if they come in with an Adult

#### **Programmes**

£1.50

# **Harleston Town**

Ground - The Recreation Ground, Wilderness Lane Harleston IP20 9DD

Telephone – Founded – 1885

Capacity: 1,100 (60 Seated)
Team Nickname: Town



#### **Driving to the Ground**



From the South take the M11 and continue on the before joining the A14 and from the North take the A14 then take the Newmarket By-pass and at junction 43 then take the first left at

the end of the slip road onto the A134 and follow the signs for A134 through four roundabouts and at the fifth take the first exit onto Needham Road just before the garage take a left into Wilderness Lane and the ground is 100 yards on the left at the Lesuire centre sign.

#### **Public Transport & Walking**



Train to **Diss Railway Station** then turn right out of the station walk down to the bottom of Station Road then take a right and walk down to Shell garage and take the **Simmonds 581 bus** to Shortford Road in Harleston then walk up London Road and take the first left into Wilderness Lane and the ground is on the right after about five minutes

#### Admission

£6 for Adults,

£3 for concessions

£1 for children or free if they come in with an Adult

#### **Programmes**

£1.00

# Haverhill Borough

Ground -The New Croft Chalkestone Way Haverhill CB9 0LD

**Telephone**: 01440 702137

Founded - 2011

Capacity: 1,000 (60 Seated)
Team Nickname: The Burgh

#### Driving to the Ground



From the north take A10 to New River Bank in Littleport then take the Branch Bank and Queen Adelaide Way to Stuntney Causeway/A142 in Ely and continue to Newmarket Victoria Tower roundabout then take the third exit onto the High Street (A1304) and at the Shell Garage take a left onto Dullingham Road (B1061) and at the end turn right onto the A143 then in Haverhill take a left for Eaton Tower Park the ground is on the left about 300 yards with ample parking



The new pitch

From the South take the A12 to Chelmsford then the A130 on the Essex Regiment Way to Chatham Green Roundabout there take the third exit onto the A143 then meege onto the A120 for Stanstead Airport then after about three miles Take the B1417 exit towards B1256 for Felsted/Stebbing and at the roundabout take the third exit onto the B1417 then do a left and first right at the Palms continue to Great Barfield there at the Coop take the first right onto the B1057 and follow the signs for V1057 to Haverhill then take a left onto the A143 to the Cricket club there turn right into Manor Road and at the end take a left and first right and first left and the ground is 100 yards on the right.

#### **Public Transport & Walking**





→ 3 mi



13 or 13A



→ 4 mins

Train to Cambridge Railway Station then take the Stagecoach East 13 or 13A bus to Millfied Road and Wratting Road walk down take the first right down Chalkestone Way they ground is 100 yards on the left

#### **Admission**

£6 for Adults,

£2 for concessions

£1 for children or free if they come in with an Adult

#### **Programmes**

£1.50

# **Ipswich Wanderers**

**Ground** - SEH Sports Ground Humber Doucy Lane Ipswich IP4 3NR

**Telephone -**: 01473 728581

**Founded** – 1980

Capacity: 2,000 (60 Seated) Team Nickname: The Wanderers



#### **Driving to the Ground**



From the North take the A14 to junction 53 and at the roundabout take the first exit onto Bury Road and go straight on at the next roundabout where it becomes Norwich Road and follow it till you reach the roundabout just after Nissan Ipswich take the first exit and go straight on at the next three roundabouts and at the fourth roundabout take the first exit into Rushmere Road and at the next roundabout take the third exit and the entrance is on the left after 100 yards.

From the South take the A12 to the A14 roundabout take the third exit at the roundabout onto the A1214 then go straight on at the next roundabout and at Yarmouth Road crossroads take a left and follow the signs for A1214 through at the next three roundabouts and at the fourth roundabout take the first exit into Rushmere Road and at the next roundabout take the third exit and the entrance is on the left after 100 yards.

#### **Public Transport & Walking**










Train to Ipswich Railway Station then walk two minutes to Station Bridge on Ranelagh Road and take the First in Suffolk & Norfolk 66 bus to outside the Hospital on Woodbridge Road walk straight on at the next roundabout then take the first left then first left into Humber Doucy Lane the ground is up a track on the right off the lane.



#### **Admission**

£6 for Adults.

£3 for concessions

£1 for children or free if they come in with an Adult

#### **Programmes**

£1.50

# Lakenheath

Ground - The Pit, Back Street, off Wings Road, Lakenheath, IP27 9HN

**Telephone -**: 01473 728581


**Founded** – 1945

Capacity: 1,000 (160 Seated)
Team Nickname: The Heath

#### **Driving to the Ground**



From the South take the A11 to Midenhall five ways roundabout there take the second exit onto the A1065 then after a mile take a left onto the B1112 for Lakenheath go straight on at the roundabout and at the Post Office take a right into Wings Road then take a right and then first left and follow the path right up to the Indoor bowling club where you park.



From the North take the A14 till it becomes the M11 then take the left lane and follow the signs for the A14 and at Junction 38 take the A11 Newmarket By-pass and join the A11till Midenhall five ways roundabout there take the second exit onto the A1065 then after a mile take a left onto the B1112 for Lakenheath go straight on at the roundabout and at the Post Office take a right into Wings Road then take a right and then first left and follow the path right up to the Indoor bowling club where you park.

#### **Public Transport & Walking**





→ 6 mins



201

→ 4 mins

Train to **Thetford Railway Station** then walk to the top of Station road and then take a right cross the road and take the **Coach Services 201 Bus** to opposite the Post Office on High Street then first left then first right into Back Street then first left at the Scout Hall and then right and at the top is the ground.

#### **Admission**

£6 for Adults.

£3 for concessions

£1 for children or free if they come in with an Adult

#### **Programmes**

£1.50

# **March Town United**

**Ground** - The GER Robingoodfellow's Lane March PE15 8HS

Telephone: 01354 653073

**Founded** – 1885

Capacity: 2,000 (300 Seated)
Team Nickname: The Hares



#### **Driving to the Ground**



From the North take the A1 to Peterborough then take A47 for Peterborough then go straight on at the next seven roundabouts following the signs for the A47 at the eighth roundabout take the second exit onto March Road go straight on at the next roundabout and at the next take the first exit then first right into Maple Grove and at the end of the road take a right then right for parking at the ground.

From the South take the M11 till junction 29 on the A14 then take the fourth exit at the roundabout onto the B1050 and take it to Hermitage Marine on the river Ouse take the second exit at the roundabout then first exit at the mini roundabout and take it to Sutton Conservative Club then take the first left into the Brook and go straight on at the next two roundabout then at the third take the first exit onto the A142 then at the Green Welly roundabout take the fourth exit on the A141 continue straight on at the next roundabout then at the next take the fourth roundabout and at the next take the first exit then first right into Maple Grove and at the end of the road take a right then right for parking at the ground.

#### **Public Transport & Walking**





 $\rightarrow$  16 mins

Train to **March Railway Station** then it's a seventeen minute walk to the ground. Walk up onto Station Road then turn right and walk down to the church and mini roundabout there take a right into county Road then first left into Cromwell Road then walk to the bottom of the road and turn right into Hereward Street, and then first left into Robingoodfellow's Lane and the ground is on the left after 100 yards.

#### **Admission**

£5 for Adults,

£2 for concessions

£1 for children or free if they come in with an Adult

#### **Programmes**

£1.50

# Mulbarton Wanderers

Ground - Mulberry Common Mulbarton Norwich NR14 8AE

**Telephone**: 07738 668407

**Founded** – 1994

Capacity: 2,000 (60 Seated)
Team Nickname: The Wanderers



#### **Driving to the Ground**



From the South take the A11 to just outside Norwich take the exit for Mulbarton third exit at the first roundabout then second exit at the next roundabout and at the end of the road take a left and continue to the village there at the Day Nursery take a right and the entrance to the ground is on the left with plenty of parking.

From the North take the A14 till it becomes the M11 then take the left lane and follow the signs for the A14 and at Junction 38 take the A11 Newmarket By-pass and join the A11till to just outside Norwich take the exit for Mulbarton third exit at the first roundabout then second exit at the next roundabout and at the end of the road take a left and continue to the village there at the Day Nursery take a right and the entrance to the ground is on the left with plenty of parking.

#### Public Transport & Walking





→ 3 mins







**→** 2

#### mins

Train to **Norwich Railway Station** then walk up to Stop De outside the Station then take the **First in Norfolk and Suffolk 5 Bus** to St Stephens Square interchange then take the **First in Norfolk and Suffolk 37 Bus** to the Rectory in the village and walk back with the ground is 25 yards on the right

#### **Admission**

£5 for Adults,

£2 for concessions

£1 for children or free if they come in with an Adult

#### **Programmes**

£1.00

# **Norwich CBS**

Ground: Football Development Centre Clover Hill Road, Bowthorpe, NR5 9ED

**Telephone** – 01603 704050 Ext. 2 **Founded** – 1888 (Norwich Union FC)

**Capacity:** 2,000 (100 Seated)

Team Nickname: CBS

#### **Driving to the Ground**



From the South take the A11 to just outside Norwich take the second exit at Travelodge and join the A47 Norwich By-pass for Swaffam then take the first exit and at the roundabout take the fourth exit and at the next roundabout take the second exit onto Dereham Road then third exit at the next roundabout then first left and then first left for parking at the FDC ground.



From the North take the A14 till it becomes the M11 then take the left lane and follow the signs for the A14 and at Junction 38 take the A11 Newmarket By-pass and join the A11till to just outside Norwich take the second exit at Travelodge and join the A47 Norwich By-pass for Swaffam then take the first exit and at the roundabout take the fourth exit and at the next roundabout take the second exit onto Dereham Road then third exit at the next roundabout then first left and then first left for parking at the FDC ground.



Train to Norwich Railway Station then take the First Bus in Norfolk and Suffolk 5, 23, 24 24A busses to Beckland Road then take the path left then first right it's a five minute walk

#### **Admission**

£6 for Adults,

£2 for concessions

£1 for children or free if they come in with an Adult

#### **Programmes**

£1.50

# Sheringham

**Ground** – Weybourne Road Ground Weybourne Road, Sheringham, NR26 8RF **Telephone**:

**Founded** – 1878

Capacity: 2,000 (100 Seated)
Team Nickname: Shannocks

#### **Driving to the Ground**



#### South

Take the M11 to Great Chesterford Junction and then take the left lane onto the A11for Newmarket and then merge onto the A14 Newmarket By Pass then take the sign for the A11 so take the left lane then at the roundabout take the third exit onto the London Road then go straight on at the next two roundabouts then take the first exit at the next onto the A134.

Then take the third exit at the Swaffam roundabout then at the mini roundabout take the second exit then go straight at the next roundabout and then first exit on the next roundabout onto the A148. Then go straight at the next roundabout then take a left at Wells services and after 700 yards take a left then first right onto Weybourne Road and at the bottom of the road take a right down to the Lesuire Centre the ground is at the back



#### North

Take the A47 to Kings Lynn then take the A148 then take a left at Wells services and after 700 yards take a left then first right onto Weybourne Road and at the bottom of the road take a right down to the Lesuire Centre the ground is at the back

#### **Public Transport & Walking**



Train to Sheringham Railway Station then take a left and walk up to Indian Quisene and take a right and walk up to the leisure Centre on the left and to the left of the leisure centre is a path up to the tenniss courts and the football ground.

#### **Admission**

£6 for Adults,

£2 for concessions

£1 for children or free if they come in with an Adult

#### **Programmes**

£1.50

# Wisbech St. Mary

Ground - Beechings Close Station Road Wisbech St Mary PE13 4SS

**Telephone**: 01945 411777 **Telephone** – 0208 6483248

**Founded** – 2004

Capacity: 1,000 (50 Seated)
Team Nickname: The Saints



The New Stand

#### **Driving to the Ground**



From the North take the A1 to Peterborough then join the A47 and continue to Guyring there take a left onto the B1187 then take a right into the High Street in Guyring and follow it to Wisbech St Mary at the Auto Shop take a left into Station Road then take the third left into Beechings Close and the ground is at the bottom with ample parking.



From the South take the M11 to Junction 26 then at the roundabout take the first exit onto the A1096 till you get to St Ives then at the Marsh roundabout take the first exit then second exit at the next roundabout and go straight on at the next roundabout then take the left for Pidley and at the end of the road take a left and at the Mad Cat pub take a right and at Warboys roundabout take the third exit onto the A141 and continue to Rings End there take the first exit at the roundabout then first right onto the B1187 then take a right into the High Street in Guyring and follow it to Wisbech St Mary at the Auto Shop take a left into Station Road then take the third left into Beechings Close and the ground is at the bottom with ample parking.

#### **Public Transport & Walking**



Taken the LNER train to **Peterborough Railway Station** and then take the **First in Norfolk Excel** to Horse Fair bus Station and take the **Stagecoach East Norfolk Green 46** from Stop 5 to St Mary's Close on the High Street and there walk back and turn left onto Station Road and take the second left into Beechings Close and the ground is at the end of the lane.



#### Admission

- £5 for Adults,
- £3 for concessions
- £1 for children or free if they come in with an Adult

#### **Programmes**

£1.50

Plus Reserve Sides of AFC Sudbury, Kings Lynn, Leiston and Needham Market Reserves



#### **Division One South**

# **Athletic Newham**

Ground: Terence MacMillan Stadium, Plaistow, 281 Prince Regent Lane, London E13 8SD

**Telephone**: 07472 525666

**Founded** – 2015


**Capacity:** 4,000 (600 Seated)

Team Nickname: LP

#### **Driving to the Ground**



Take the M11 to Junction 4 and merge onto the North Circular Road to Newham Roundabout there take the second exit onto the A13 and leave at the next junction for Plaistow and at the lights take a right then first right onto Prince Regent Lane you will see the Stadium on the right then take a right into the stadium where there is plenty of parking.



#### **Public Transport & Walking**









→ 2 mins

Train to any of the major **London Railway Stations** then take the Hamersmith & City Underground Line to **Plaistow Underground Station** and then take the **London Bus 473** to outside of the ground

#### **Admission**

£5 for Adults.

£3 for concessions

£1 for children or free if they come in with an Adult

# Barkingside

Ground - Cricklefield Stadium off High Street 468 High Street Ilford IG1 1UE

Telephone: 0208 514 8352 Nickname: The Blues Founded: 1898

Ground Capacity: 3,500 (200 Seated)

#### **Ground Guide**

The Cricklefield Stadium is a multi-use stadium which is home of both Ilford FC. There is an athletics track runs around the pitch and the stadium, which holds 3,500 people and consists of three fully terraced sides, one side housing a small covered terrace which is set just behind the dugouts.

The main stand is opposite which has a press box and directors seating accommodating 216 fully covered although views are poor due to the athletics track. Behind one goal is an open terrace. A tea bar is open on matchdays. With ample parking if using the High Road entrance to the ground. The ground boasts an elevated indoor viewing area from the excellent bar area.



#### **Driving to the Ground**



#### North & South

From the North take the M25 to Junction 28 then take the A12 towards London, or from the South take the M25 Junction 29 and take the A127 towards London. The A12 and A127 meet at Gallows Corner, where you should stay on the A12 towards London. At the Moby Dick junction of the A12, turn left into Whalebone Lane North (A1112) then continue at the next junction into Whalebone Lane South and continue past the McDonalds (on the right) then at the next junction turn right onto the High Street and continue this road to Seven Kings roundabout keep in the left hand lane with The entrance to the ground is some 400

yards past the station with the Cauliflower pub (on the right hand side) being the point at which both coaches and those in cars or on foot should turn left into the car parks.

#### **Public Transport & Walking**





#### $\rightarrow$ 10 mins

Train to **Seven Kings Railway Station** For Green Lane Turnstiles walk out onto Seven Kings Road and turn left walk down to the crossroads turn right into Green Lane then walk on down past the ESSO Garage and till just before Denise Cafe there is a cap between the houses walk up the lane the ground is in front of you.

For High Street Turnstiles walk south east on High Street down to the Cauliflower pub the lane is directly opposite and know has a sign for the ground above it's the first road past Highbury Street walk down the lane past the bowling club down the lane to the ground with the cemetery wall on your left if you gone to Clark Drive you missed it.

#### Admission

Adults £6 OAP's/Students £4 Under 16's £2

#### Programme

£2.00

# Benfleet

Ground - The Brockwell Stadium Park Lane Canvey Island SS8 7PX

Telephone - 01268 682991

Founded – 1945 (Benfleet United FC)

Capacity: 4,000 (500 Seated)
Team Nickname: The Fleet



### **Driving to the Ground**



#### North

Take the M25 to junction 29 then at the roundabout and take the first exit onto the A127 then take the A176 exit and take the first exit at the roundabout and go straight on at the next two and at the third take the first exit onto the A1321.

Then at the second roundabout take the third exit onto the A132 then at the next take the second exit onto the A13 then at the end keep in the left lane which will take you onto the A130 (Canvey Way). At the next roundabout take the second exit onto the B1014 and go through two roundabouts. You will enter the one way system where you need to keep left. You will eventually pass the Transport Museum on your right and just after it turn right at the mini roundabout into Park Lane for the ground and there is plenty of free parking around the ground.

### South



Take the M25 to junction 30 and at the roundabout take the third exit and take A13 towards Southend, follow this road until you reach the end then follow the above directions.

### **Public Transport & Walking**





21, 21A, 22, or 27



→ 5 mins

Train to **Benfleet Railway Station** the **First in Essex 22 or 27 buses** to be dropped directly outside Park Lane from there its turn right and walk up the lane and at the top cross the car park to the ground. Alternatively, you can use the **First in Essex 21 or 21A** to be dropped by the sea wall. From here, continue walking in the direction you travelled across some playing fields, and you will see the ground on your left.

#### Admission

£5 for Adults,

£3 for concessions

£1 for children or free if they come in with an Adult

### **Programmes**

£1.50

### **Brimsdown**

Ground - Chadfield's Street Ground Chads Road Tilbury Essex RM18 8NL

**Telephone** - 01375 843093

**Founded** – 2013

Capacity: 4,000 (350 Seated)
Team Nickname: Down



### **Driving to the Ground**



From the M25 At junction 30/31, from the North first exit and from the south third exit at the roundabout onto the A13 and then about 2 miles after the turning for Lakeside take the exit for Tilbury Docks (A1089). Follow this road until the roundabout with Asda on your right then take the first left into Dock Road and follow this past Tilbury Town Station, then take the first exit at the mini-roundabout into Calcutta Road, then at the traffic lights take a left into St Chad's Road and follow for 3/4 mile. After you pass Lady Tattoo on your left hand side, take the next left and the ground is there. There is a small car park at the ground, otherwise it is street parking.

### **Public Transport & Walking**



Train to **Tilbury Town Railway Station** then it's a 14 minute walk to the ground. Come out of the main ticket office and turn right down Calcutta Road towards Broadway then cross over and take a left into Lansdown Road and after 200yards turn left into Toronto Road walk up to the Circle roundabout and then turn first right into South View Avenue. After 100yards you will come to a mini roundabout take a left and walk into St Chads Road walk on past the park and keep going for about 300 yards then turn left into Chadfield and follow the road round to the end the ground is just off to the right.

#### **Admission Price**

£5 Adults £2 for OAP and Under 16

# **Burnham Ramblers**

Ground - Leslie Field Stadium, off Springfield Road, Burnham-on-Crouch, CM0 8TE

**Telephone:** 01621784383 **Nickname:** The Ramblers

Founded: 1900

Ground Capacity: 2,200 (200 Seated)



The Clubhouse

### **Driving to the Ground**



Leave the M25 at junction 28 and at the roundabout take the first exit from the North and third exit from the South and take the A12 until you reach the turn off for Maldon at Junction 17 then at the roundabout take the fourth exit and carry on to the A130 and take the Battlesbridge turn of and then at the next roundabout where you take the first exit then at the next take the fourth roundabout on the A132.

Just before you get to Burnham on Crouch there is a garage on the left-hand side with Springfield Road about quarter of a mile past the garage on the right, then turn right into Springfield Road, then take the second turning on the right and then first right and drive through the gates of the ground.

For the car drivers don't use the postcode it would take you to the local yacht club so put Springfield road on the sat nav.

### **Public Transport & Walking**





 $\rightarrow$  2 mins

Train to **Burnham on Crouch Railway Station** then walk 15 minutes from the railway station, so you walk down the station approach road turn left and walk up Church Road then first left into Maldon Road then third left into Springfield Road and the ground is at the top of the lane.

### Admission

Adults £6 Children and O.A.P £3

# Coggeshall United

Ground - The Crops, West Street, Coggeshall, C06 1NT

**Telephone**: 01376 562843

**Founded** – 2017

**Capacity:** 2,000 (200 Seated)

Team Nickname: United or Weavers

### **Driving to the Ground**



From the North and South take the M11 to Junction 8 then take the at the roundabout second exit from the south and first exit from the North on the A120 at the Priory Road Roundabout take the third exit onto the A120 and keep on the road till Coggeshall there take a right and the ground is on the right after 100 yards with ample parking



### **Public Transport & Walking**







→ 5 mins

Train to **Marks Tey Railway Station** then walk down Station by turning right at the end of the Station Approach then at the roundabout turn left and at the lights cross the road to the **First in Essex 70 bus** going to Chelmsford Town Centre and get off at the Nursery on West Street then walk a few yards and cross the road walk down the lane to the ground

#### **Admission**

£5 for Adults, £3 for concessions £1 for children or free if they come in with an Adult

# **Frenford**

Ground - Jack Carter Centre, 161 The Drive, Ilford IG1 3PS

Telephone:

Founded – 1928 (Frenford Senior FC)

Capacity: 2,000 (100 Seated)
Team Nickname: Senior

### **Driving to the Ground**



Take the M11 to Junction 4 and merge onto the North Circular Road to the A12 where you use the two left lanes and at Redbridge roundabout take the second exit and take the second right at the church lights into the Drive and the ground is 300 yards on the left where there is ample parking.



Frenford FC

### **Public Transport & Walking**





Take London Underground Central Line to **Redbridge Underground Station** come out of the main entrance on to Eastern Drive turn left and take the second road on the left into The Drive the ground is 300 yards down on the left.

#### **Admission**

£5 for Adults,

£3 for concessions

£1 for children or free if they come in with an Adult

# Hackney Wick

Ground - London Marathon Community Track Siding Street, Queen Elizabeth Olympic

Stadium, London E20 **Telephone**: 07960 384338

Founded – 1995 (Bari FC merged in 2017 with Hackney Wick FC)

**Capacity:** 2,000 (400 Seated)

Team Nickname: HW

### **Driving to the Ground**



Take the M11 to Junction 4 and merge onto the North Circular Road to the A12 where you use the two left lanes and at Redbridge roundabout take the second exit and take the fifth exit onto the A12 and take it to the Lee Valley Centre where you take the slip road for the A106 for Dalston and follow the Eastway left after the lights and park at the Copper box arena and walk through the Olympic park and past West Ham Ground there ground is in front of you.



### **Public Transport & Walking**











 $\rightarrow$  4 mins

Train to Stratford Railway Station then take the DLR to Pudding Lane then from the Station walk around the main London Stadium and the ground is beside the West Ham Store.

### **Admission**

Adults £6
Concessions and Children £3

### **Programme**

£1.00

# **Halstead Town**

Ground - Rosemary Lane Broton Industrial Estate Halstead CO9 1HR

**Telephone** - 01787 472082

**Founded** – 1879

Capacity: 3,000 (400 Seated)
Team Nickname: The Humbugs



### **Driving to the Ground**



From the South and North take the M11 to Stanstead Airport then keep in the left hand two lanes and join the A120 and at the second exit take the second exit onto the A131 at Braintree carry on through two roundabouts and at the Esso garage in Halstead take a left into Butler Road and then first right into Chapel Road and at the MOT station turn left into Rosemary Lane and the ground is at the end of the Lane.

### **Public Transport & Walking**





 $\rightarrow$  2 mins





 $\rightarrow$  8 mins

Train to **Witham (Essex) Railway Station** then walk out of the main door and walk across Braintree Road and take the **Stephenson 38 Bus** to Trinity Street Halstead then walk past the cottage to just before Halstead Library (opposite) there take a left into Butler Road and walk past the Locomotive pub then take the second left into Chapel Lane then take the first left then when the lane forks take the left fork to the ground

#### Admission

£6 for Adults,

£2 for concessions

£1 for children or free if they come in with an Adult

### **Programmes**

£2.00

# Harwich & Parkeston

Ground - The Royal Oak Ground Main Road, Dovercourt Harwich CO12 4AA

**Telephone** - 01255 503643

**Founded** – 1877

Capacity: 2,000 (400 Seated)
Team Nickname: The Shrimpers



### **Driving to the Ground**



From the South and North take the M11 to Stanstead Airport then keep in the left hand two lanes and join the A120 and follow the signs for the A120 through a number o roundabouts then at Mark Tey join the A12 then after a few miles take the A120 sign for Harwich and at Dovercourt roundabout Harwich take the fourth exit and at the Hospital roundabout take the first exit and the ground is opposite Asda on the Main Road



### **Public Transport & Walking**





 $\rightarrow$  6 mins

Train to **Dovercourt Railway Station** then come out of the main entrance and walk down the Kingsway till you get to Lloyds Bank there turn left and walk down Main Street till you get to Asda the ground is opposite the supermarket there is a lane which will lead you to the ground on the left.

#### **Admission**

£5 for Adults,

£2 for concessions

£1 for children or free if they come in with an Adult

### **Programmes**

£1.50

# Holland

Ground - The Rush Green Bowl Rush Green Road Clacton-on-Sea Essex CO16 7BQ

**Telephone** – 07833 467395

**Founded** – 2006

Capacity: 3,000 (200 Seated)
Team Nickname: The Seasiders



### **Driving to the Ground**



From the North take the A12 till just outside Colchester there join the A120 from South use the A120 then take the slip road for the A133 go straight on at the first roundabout and the third exit at the next and at the St. Osyth roundabout take the third exit onto St. Osyth Road which becomes Little Clacton Road and at the bottom take the left exit onto St Johns Road and at the mini roundabout beside the fish shop take the second exit go straight on at the next two roundabouts at the lights at Close Lane crossroads take a right into Rush Green Road go straight on at the mini roundabout and the ground is on the right and ther is ample parking.

### **Public Transport & Walking**









 $\rightarrow$  12 mins

Trains to **Clacton Railway Station** are at 34 minutes past the hour. Cross the Road walk down the Groves take the first right and then right again cross the road and take the first left into Merideth Road at the end then take a left and then right into St Osyth Road past Clacton citadel and across from the Bryns garage take either the **First in Essex 5 bus** to Coppins Green take a left into Rush Green Road and the ground is across the road a further eight minutes away.





 $\rightarrow$  3 mins





 $\rightarrow$  12 mins

For midweek games you have to get the train to **Thorpe-le-Soken Railway Station** walk over and take the **First Bus in Essex 3 bus** to Clacton, opposite Coppins Green on St. Osyth Road from there you turn left and the ground is 9 minutes down the right going home walk down to the railway station and take the train home.



**Dulwich Road pavilion** 

### **Admission**

£5 for Adults,

£2 for concessions

£1 for children or free if they come in with an Adult

**Programmes** 

£1.00

# Little Oakley

Ground - Memorial Ground Lodge Road Little Oakley CO12 5ED

**Telephone** 01255880370

**Founded** – 1945

Capacity: 2,000 (100 Seated)
Team Nickname: The Acorns



### **Driving to the Ground**



From the South and North take the M11 to Stanstead Airport then keep in the left hand two lanes and join the A120 and follow the signs for the A120 through a number of roundabouts then at Mark Tey join the A12 then after a few miles take the A120 sign for Harwich and at Great Bradfield take a right for Great Oakley and at the War memorial take a left for Great Oakley and go through the village till you get to Little Oakley and then take first left then first left for the car park

### **Public Transport/Walking**





 $\rightarrow$  2 min





→ 8 mins

Train to Misterley Railway Station then opposite the railway station take the First in Essex 104 Bus going to Harwich and get off at Earls Lane at the General Store walk a few yards and at the bend cross the road and walk down the lane to the ground.

#### Admission

£5 for Adults,

£2 for concessions

£1 for children or free if they come in with an Adult

#### **Programmes**

£1.50

# May & Baker

Ground: Gale Street Ground Gale St, Goresbrook, Dagenham RM9 4TX

**Telephone** – 020 8595 7324

**Founded** – 2004

Capacity: 4,000 (250 Seated) Team Nickname: M & B

### **Driving to the Ground**



Take the M11 to Junction 4 and merge onto the North Circular Road to the Newham Roundabout there take the first exit onto the A13 and after two miles take a left at the Self-Storage on the right into Gale Street the ground is on the right.



### **Public Transport**











 $\rightarrow$  8 mins

Take the Hammersmith & City Line to **Barking Underground Station** then turn left and take the London Bus 283 to Gale Street and walk up the lane to the ground.

### **Admission**

£5 for Adults,

£2 for concessions

£1 for children or free if they come in with an Adult

### **Programmes**

£1.50

# **Newbury Forest**

Ground - Oakside Stadium Station Road Barkingside IG6 1NB

Telephone - 020 8550 3611

Nickname: Forest Founded: 2003

Ground Capacity: 3,000 (250 Seated)



### **Driving to the Ground**



From the M25 join the M11 at Junction 26 then follow the M11 to junction 4, take the A406 (S) exit to North Circular/ A12/ A13 the A406 North Circular and exit at the Redbridge roundabout. Follow A12 away from London into Eastern Avenue until you reach the Gants Hill roundabout. Take the second exit into Cranbrook Road for around a mile and a half and just after the cricket ground on your left take a right into Tanners Lane.

Follow this road past Sainsbury's and you will see the sign for the Football Club follow the road past Barkingside Underground station take the left fork go up the hill and the entrance to ground is on other side of the bridge which is a sharp right

### **Public Transport & Walking**





 $\rightarrow$  2 mins





 $\rightarrow$  3 mins

Take the train to **Barkingside Underground Station** on the Central Line and then walk up the path from underground station at the end of the Cul-De-Sac turn right into Station Road walk over the bridge and right down the lane it's only a 3 minute walk.



#### **Admission**

Adults £6 Concessions £3 Children under 12 Free

### **Programme**

£2.00

# White Ensign

**Ground** – Basildon Sports Ground, Gloucester Park, Crane Farm Road, Basildon SS14

3GR

**Telephone:** 01702 520 482

Nickname: Ensign Founded: 1951

Ground Capacity: 3,000 (400 Seated)

### **Driving to the Ground**



From north and South use the M25 junction 29 then fourth exit from the south and second exit from the north and join the A127 and continue down to Basildon then take the slip road for the A176 for Basildon then first exit at the first roundabout and straight on at the next one and at the next take the first exit onto Cranes Farm Road then at the next take the third exit to take you back the way you came and the entrance for the ground is on the left after 100 yards



### **Public Transport**











 $\rightarrow$  3 mins

Train to Billericay Railway Station then walk over and take the First in Essex 100 bus to B& Q then walk down to the lights cross the road then take a left and then first right for the sports ground.



Eastwoodbury Lane Stand

### Admission

£5 for Adults,

£2 for concessions

£1 for children or free if they come in with an Adult

### **Programmes**

£1.50

# Wivenhoe Town

Ground - Broad Lane Sports Ground Elmstead Road Wivenhoe CO7 7HA

**Telephone** – 07565364019

Founded – 1925 (Wivenhoe Rangers FC)

Capacity: 3,000 (200 Seated)
Team Nickname: The Dragons



### **Driving to the Ground**



From the South and North take the M11 to Stanstead Airport then keep in the left hand two lanes and join the A120 and follow the signs for the A120 through a number of roundabouts then at Mark Tey join the A12 then after a few miles take the sign for Colchester A133 then at the roundabout take the second exit onto the A133 and continue on the A133 through ten roundabouts and take the first right after University of Essex Campus onto Elmstead Road and continue on at the crossroads and take a left for the ground and parking area.

### **Public Transport & Walking**





 $\rightarrow$  2 min





 $\rightarrow$  8 mins

Train to **Colchester Railway Station** take the **First Essex 62 Bus** to the Flag Pub in Wivenhoe then back track a few yards and take the right junction and walk up the road at the end on your right is the ground.



### **Admission**

£7 for Adults.

£3 for concessions

£1 for children or free if they come in with an Adult

### **Programme**

£1.50

# **Wormley Rovers**

Ground - Wormley Sports Club, Church Lane, Wormley, EN10 7QF

**Telephone** - 01992 460650

**Founded** – 2004

Capacity: 1,000 (60 Seated)
Team Nickname: The Bec

### **Driving to the Ground**



From the A10 take A1170, turn off for Broxbourne and Turnford and then turn left at the New River Arms, then left again into Church Lane. Ground 1/4 mile on the right.



### **Public Transport**











 $\rightarrow$  16 mins

Train to **Theobalds Grove Railway Station** then take the **Arriva in the Herts and Essex 310 bus** from Stop B and get off at the Queens Head in Wormley and have a nice pint and friendly atmosphere before going to the ground which is first then left into Church Lane and the ground is on the left after 16 minutes or about a mile.



### **Admission**

£6 for Adults,

£3 for concessions

£1 for children or free if they come in with an Adult

### **Programme**

£1.50

Plus reserve side Brightlingsea Regent,



This is Step 5 Football National League System Step 9 Pyramid leading to the Rymans League Division One South

# Clapton

Ground - Old Spotted Dog, Disraeli Road, Forest Gate, London E7 9NP

Telephone: 020 3652 2951 Nickname: The Tons Founded: 1877

Ground Capacity: 2,000 (200 Seated)



### **Driving to the Ground**



From the M25 leave at Junction 27 and take M11 to Junction 4 and merge onto the North Circular Road then take the A12 exit toward Central London/ Stratford/ Chelmsford/ Romford then at the roundabout take the fifth exit onto Eastern Avenue and then after just over 700

yards exit the A12 and follow the sign for Wanstead. Carry through the lights at the cross road then take a left onto the A1008 and then after 700 yards at the mini roundabout take the second exit onto Central Road then follow the signs for the A114 just under two miles at the lights at The Gate Centre Take a right along Romford Road then first right into Disraeli Road the ground entrance is at the bottom of the road.



From the M25 take Junction 31follow the A13 to Plaistow junction (A112) follow A112 along Prince Regent's Lane straight across two sets of lights. At 3rd set of lights, turn right onto Clegg St. Go straight across the next set of lights onto Upton Lane Follow this to the Gate then take a left along Romford Road then first right into Disraeli Rd the ground entrance is at the bottom of the road.

### **Public Transport & Walking**





 $\rightarrow$  11 mins

Train to **Forrest Gate Railway Station** then 11 minute walk come out of Forest Gate station turn right and walk down Woodgrange Road till the cross roads then turn right along Romford Road then first right into Disraeli Rd the ground entrance is at the bottom of the road.



Dutch Euro (New Stand)







ightarrow 20 mins

The alternative is to take the District Line to **Plaistow Underground Station** then take the second left into Stopford Road this becomes Upton Road and continue up to the Gate Centre at the crossroads then take a left along Romford Road then first right into Disraeli Road the ground entrance is at the bottom of the road.

### **Admission**

Adults £6 Concessions and Children £3

### **Programme**

£1.00

### Cockfosters

Ground - Chalk Lane Cockfosters EN4 9JG

Tel: 0208 449 5833



### **Public Transport**







Take the underground on the Piccadilly Line to Cockfosters Station cross the road turn left into Chalk Lane and follow the road to the right past the cricket ground and the ground is on the right

### **Admission Price**

£5 Adults £2 for OAP and Under 16

# Enfield 1893

Ground - Barrows Farm Stadium Elizabeth Way Harlow CM19 5BE

**Telephone**: 01279 443196

Nickname: The E Founded: 2007

Ground Capacity: 3,000 (500 Seated)

### **Driving to the Ground**



From the M11 exit at junction 7 take the fourth exit or the second exit from the South at the roundabout and head for Harlow and follow the road north. At the second roundabout take a left into Second Way, sign posted town centre and leisure centre.



Go over a couple of roundabouts until you get to the Water Centre roundabout. Take the first exit here and then at the next roundabout the second exit. Finally, take the third exit into Elizabeth Way at the next one and at the end of this road take the second exit at the roundabout and immediately left into the car park for the ground. Parking is free at the ground.

### **Public Transport & Walking**





→ 20 mins

Train to **Harlow Town Rail Station** then walk out of the main hall at the station and walk up the lane to the roundabout take a slight right then walk straight on down Elizabeth Way then it's a mile to the ground which is on the right hand side just before the roundabout.

### **Admission**

Adults £6 Concessions and Children £3

### **Programme**

£1.00

# **Hadley**

Ground -The Brickfield, Brickfield Lane, Arkley EN5 3LD

Telephone:

Nickname: The Bricks

Founded: 1876

Ground Capacity: 2,000 (100 Seated)



### **Driving to the Ground**



Take the A1/M1 to Stirling corner roundabout then take the first exit for New Barnet and at the Gate Guest house on the right take a left into the Brickfields the take a left the ground is on the left.

### **Public Transport**



Train to **New Barnet Railway Station** then walk over to Stop Q and take the **Transport for London 107 bus** to Brickfield Lane its and two minute walk to the ground.

### **Admission Price**

Adults £6 OAP's/Students £3 Under 16's £1

### **Programme**

£1.00

# Hashtag United

Ground - Coles Park Stadium, White Hart Lane, Tottenham, London N17 7JP

Telephone: 01707 873187

Founded: 2018 Nickname: United

Capacity: 2,500 (280 Seated)



### **Driving to the Ground**



From the North and South Leave Junction 25 and from the north its third exit at the roundabout and from the south its first exit onto the A10 and at Edmonton roundabout take the second exit to continue on the A10 to just before the Great Cambridgeshire Post Office (with the church on your left) there get on the right lane at the lights and then turn right into White Hart Lane and the ground is on the left after Asda Filling station.

### **Public Transport & Walking**













The nearest station is Wood Green Underground Station on the Piccadilly Line. From there walk two minutes out onto Redvers Road Stop V and take London Bus W3 (destination Northumberland Park) passes the ground and get off at Noel Park. The entrance is on White Hart Lane, some 500 yards west of White Hart Lane's junction with the Great Cambridge Road (the A10) and is opposite the former Bridisco factory.















#### 3 mins

From Anglia take the train to Liverpool Street Railway Station and then take the London Overground to Silver Street Railway Station and then take **London Bus W3** (destination Northumberland Park) passes the ground and get off at Noel Park. The entrance is on White Hart Lane, some 500 yards west of White Hart Lane's junction with the Great Cambridge Road (the A10) and is opposite the former Bridisco factory.

### **Admission**

Adults £6
Concessions and Children £5

### **Programme**

£1.00

# **Hoddesdon Town**

Ground - Lowfield Sports Ground Park View, Hoddesdon, EN11 8PX

**Telephone**: 01992 463133 **Nickname**: The Lilywhites

Founded: 1879

Ground Capacity: 3,000 (150 Seated)



### **Driving to the Ground**



Take the M25 to Junction 25 and from the North take the first exit and from the South take the third exit onto the A10 and go straight on at the next roundabout then take the slip road for Hoddesdon A1170 then at the roundabout take the second exit onto Dinant Link and at the Sun roundabout take the third exit and take a right at the Taverners Clock Tower into Pauls Lane continue to the roundabout then take the second exit into Brocket Way then second left into Park View.

### **Public Transport**





 $\rightarrow$  20 mins

Train to **Rye House Railway Station** go out of the main entrance turn left and walk to the main road there turn left and go up Rye road to the roundabout there turn left into Stanstead Road then turn right at the Boars Head pub then go left at the first roundabout then straight on at the next into Amwell Street and continue on where it narrows and becomes High Street and at the end of the prescient take the first road on your right at Barclays Bank into Brockett Street then first left at Aldi then second left into Park Road the gates to the ground are in front of you at the top of the road.

### **Admission Price**

£5 Adults £2 for OAP and Under 16

# **Ilford**

Ground - Cricklefield Stadium off High Street 468 High Street Ilford IG1 1UE

Telephone: 0208 514 8352 Nickname: The Foxes

Founded: 1881

Ground Capacity: 3,500 (250 Seated)

#### **Ground Guide**

The Cricklefield Stadium is a multi-use stadium which is home to both Ilford FC and Waltham Forest at the current time. There is an athletics track runs around the pitch and the stadium, which holds 3,500 people and consists of three fully terraced sides, one side housing a small covered terrace which is set just behind the dugouts.

The main stand is opposite which has a press box and directors seating accommodating 216 fully covered although views are poor due to the athletics track. Behind one goal is an open terrace. A tea bar is open on matchdays. With ample parking if using the High Road entrance to the ground. The ground boasts an elevated indoor viewing area from the excellent bar area.

### **Driving to the Ground**



From the North take the M25 to Junction 28 then take the A12 towards London, or from the South take the M25 Junction 29 and take the A127 towards London. The A12 and A127 meet at Gallows Corner, where you should stay on the A12 towards London. At the Moby Dick junction of the A12, turn left into Whalebone Lane North (A1112) then continue at the next junction into Whalebone Lane South and continue past the McDonalds (on the right) then at the next junction turn right onto the High Street and continue this road to Seven Kings roundabout keep in the left hand lane with The entrance to the ground is some 400 yards past the station with the Cauliflower pub (on the right hand side) being the point at which both coaches and those in cars or on foot should turn left into the car parks.



### **Public Transport & Walking**





### $\rightarrow$ 10 min

Train to **Seven Kings Railway Station** For Green Lane Turnstiles walk out onto Seven Kings Road and turn left walk down to the crossroads turn right into Green Lane then walk on down past the ESSO Garage and till just before Denise Cafe there is a cap between the houses walk up the lane the ground is in front of you. For High Street Turnstiles walk south east on High Street down to the Cauliflower pub the lane is directly opposite and know has a sign for the ground above it's the first road past Highbury Street walk down the lane past the the bowling club down the lane to the ground with the cemetery wall on your left if you gone to Clark Drive you missed it.

_						
Α		m	is	e i	$\cap$	М
	l a					ш

Adults £6
Concessions and Children £3

### **Programme**

£1.00

# Redbridge

Ground - Oakside Stadium Station Road Barkingside IG6 1NB

**Telephone** - 020 8550 3611 **Nickname**: The Motormen

Founded: 1934 (Ford Sports Dagenham AFC)

Ground Capacity: 3,000 (250 Seated)

### **Driving to the Ground**



From the M25 join the M11 at Junction 26 then follow the M11 to junction 4, take the A406 (S) exit to North Circular/ A12/ A13 the A406 North Circular and exit at the Redbridge roundabout. Follow A12 away from London into Eastern Avenue until you reach the Gants Hill roundabout. Take the second exit into Cranbrook Road for around a mile and a half and just after the cricket ground on your left take a right into Tanners Lane.



Follow this road past Sainsbury's and you will see the sign for the Football Club follow the road past Barkingside Underground station take the left fork go up the hill and the entrance to ground is on other side of the bridge which is a sharp right

### **Public Transport & Walking**







 $\rightarrow$  3 mins

Take the train to **Barkingside Underground Station** on the Central Line and then walk up the path from underground station at the end of the Cul-De-Sac turn right into Station Road walk over the bridge and right down the lane it's only a 3 minute walk.



#### **Admission**

Adults £6 Concessions £3 Children under 12 Free

### **Programme**

£2.00

# Saffron Walden Town

Ground - The Meadows 1 Catons Lane, Saffron Walden Essex CB10 2DU

**Telephone** - 01799 520980

Founded – 1872 (Saffron Walden FC Oldest club in the county)

Capacity: 2,000 (610 Seated)
Team Nickname: The Wardens

### **Driving to the Ground**



Take the M11 to junction 9A then from the south take the second exit then straight on at the next roundabout from the North take the first exit one the A1301 then straight on at the next onto the B184 to the Saffron Walden then just past the petrol station on Bridge Street at the crossroads take a left Castle Street and at the top of Castle Street take a left into Little Walden Road then first left into Catons Lane and the ground is at the bottom of the lane on the left with plenty of parking.



**David Baulkham** 

### **Public Transport & Walking**







 $\rightarrow$  3 mins

Train to **Cambridge Railway Station** then walk out to Stop 3 outside the station and get the **Stagecoach East Citi 7** to High Street in Saffron Walden turn left and walk back down the High Street to Anna Shop on the left there take a right into George Street then walk up to the mini roundabout and take the first exit onto Common Hill. Take the first left after the Victory pub into Cantons Lane down the hill then the ground is on the left.

#### Admission

£5 for Adults,

£2 for concessions

£1 for children or free if they come in with an Adult

### **Programmes**

£1.50

# Sawbridgeworth Town

Ground - Crofters End Sawbridgeworth CM21 0DE

**Telephone**: 01279 722039 **Nickname**: The Robins

Founded: 1897

**Ground Capacity:** 2,500 (175 Seated)

### **Driving to the Ground**



Take M11 to Junction 7 and from the north take the fourth exit and from the south take the second exit at the roundabout onto the A414 and go straight on at the next three roundabouts and at Harlow Mill roundabout take the third exit onto the A1184 and at Sawbridgeworth crossroads mini roundabout take a left into West Road then first right into Crofters and the ground is 100 yards straight on.



### **Public Transport & Walking**





 $\rightarrow$  8 mins

Train to **Sawbridgeworth Railway Station** turn right and walk straight up Station Road at the first mini roundabout turn right then at the next turn left up West Road and then take the first left into Crofters End the ground is at the end of the road through a gate.

### Admission

Adults £6
Concessions and Children £3

#### **Programme**

£1.00

# **Southend Manor**

Ground - Southchurch Park Arena Northumberland Crescent Southend-on-Sea SS1 2XB

**Telephone**: 01702 615577 **Nickname**: The Manor

Founded: 1955

**Ground Capacity:** 2,000 (500 Seated)

### **Driving to the Ground**



From M25 take Junction 29 and follow the A127 to Southend. As you come into Southend follow signs for Central Seafront and this takes you past The Kursaal where you go left at the traffic lights (with seafront in front of you) and then go along the seafront until you get to a road called Lifstan Way on your left (just after you pass Ocean Beach Café on your right).

This road will take you past the ground and then as you pass ground take immediate left into Northumberland Crescent. Follow this for about 100 yards until you come across the entrance to Southchurch Park car park on your right and follow the road past the cricket ground to the ground.

### **Public Transport & Walking**





 $\rightarrow$  6 mins

Train to **Southend East Railway Station** then take the footbridge and take a right and walk to Aberslie Road cross the road and then take the first right into Kensington Road and then take the second on the left into Northumberland Avenue then take the entrance to the Cricket Ground and then take the path to the ground.



#### **Admission**

Adults £6 Concessions and Children £3

**Programme** 

£1.00

# Sporting Bengal United

Ground - Mile End Stadium Rhodeswell Road London E14 7TZ

**Telephone**: 020 8980 1885 **Nickname**: The Tons

Founded: 1996

Ground Capacity: 2,000 (200 Seated)

### **Driving to the Ground**



Take the M11 and then merge onto the North Circular Road and then at Redbridge take the slip road and at the roundabout then take the fifth exit then continue to Tesco at Bromley le Bow and after crossing the railway take a left into Twelvetrees Road then first left at Bow School then at the end take a right into Devas Road and go straight on at the mini roundabout and straight on at the next roundabout and the ground is on the right

### **Public Transport/Walking**





309 or 339



 $\rightarrow$  3 mins

Train to Limehouse Railway Station then London Buses 309, 277, D6, D7 and at Mile End Underground Station then take the London Buses 339, 323, 25, 205, and 425 and they drop you outside the ground.





ightarrow 10 mins

Walking from **Limehouse Railway Station** go out onto Commercial Road and turn right walk to bridge and take a left into Lowells Street walk till the end then turn right in Salmon Road follow the road round and then take a left into Turner Road and walk through under the railway bridge and take the path past the stake across the park to the Mile End Stadium.



### **Admission**

Adults £6 Concessions and Children £3

Programme

£1.00

# St Margaretsbury

Ground - Recreation Ground Station Road Stanstead Abbotts SG12 8EH

**Telephone** - 01920 870 473

Nickname: The Bury

Founded: 1894 (Stanstead Abbotts FC) Ground Capacity: 1,000 (70 Seated)



### **Driving to the Ground**



Take the A10 Cambridge Road, exit turnoff for Harlow/Chelmsford, second exit from the south and first exit at the roundabout onto A414 to Harlow. Then 400 yards take the third exit off roundabout onto B181 Station Road to Stanstead Abbotts with the ground is a ¼ mile on right with a small lane leads you to the cricket ground where you park then walk over to the football ground.

### **Public Transport**





→ 4 mins

Train to **St Margaret's (Herts.) Railway Station** then turn right walk down Station Road over the bridge then first left into the cricket ground/Tennis Courts the football pitch is at the end of the lane.

#### Admission Price

Adults £6 OAP's/Students £3 Under 16's £1

# **Stansted**

Ground - Hargrave Park, Cambridge Road, Stansted CM24 8BY

Telephone: 07921403842 Nickname: The blues Founded: 1902

Ground Capacity: 2,000 (200 Seated)



#### **Driving to the Ground**



Exit M11 at junction 8, take A120 west and cross first roundabout and at next roundabout take right exit, follow road into Stansted Mountfitchet. Once in Stansted Mountfitchet look for Esso Petrol Station on your left then drive past and ground entrance is approx. 200 yards on the left.

#### **Public Transport & Walking**





 $\rightarrow$  10 mins

Train to **Stansted Mountfitchet Rail Station** and it's a 10 minute walk to the ground. From the station turn left out of the station on to Station Road and then take the first left into Chapel Hill then at the end turn right onto Cambridge Road walk up the road past the Coop cross over the road and the lights and the entrance to the ground is up a lane on the left across from the pink house or first lane after the tennis courts.

#### Admission

Adults £6

Concessions and Children £3

#### **Programme**

£1.00

## **Takeley**

Ground - Station Road, Takeley, CM22 6QA

**Telephone**: 020 8524 4666

Nickname: The Ley Founded: 1903

Ground Capacity: 2,000 (100 Seated)

#### **Driving to the Ground**



From the M11 take B1256 from North and South and at the roundabout that fifth from the south and second from the North and head for Takeley and at the Four Ashes pub take a right at the mini roundabout and the ground is one hundred yards on the left.



#### **Public Transport/Walking**







 $\rightarrow$  3 mins

Train to **Stansted Airport Railway Station** then walk over to the Airport Coach Bus Station take the **Arriva in Essex 508 Bus** to The Four Ashes pub on Dunmow Road. Take a right after crossing the road and walk down a few yards on road the entrance is just past the bridge on the left.

#### **Admission**

Adults £6 Concessions and Children £3

#### **Programme**

£1.00

## Walthamstow

Ground - Wadham Lodge Sports Ground, Kitchener Road Walthamstow, E17 4JP

**Telephone**: 0208 514 8352 **Nickname**: The Stags

Founded: 1964 (as Leyton Pennant) Ground Capacity: 3,500 (200 Seated)



#### **Driving to the Ground**



The Ground is just off the A406 (North Circular Road). So from the West take the M40/A40 to Hanger Lane roundabout there take the second exit onto the A406 till Arnos Park there take a right at the lights then at Lee Valley Park (on your right) take the exit.

From the Crooked Billet Roundabout head south onto the A112 (Chingford Road) by taking the fourth exit and then take the first left into Brookscroft Road (St John's Church on the corner) and then follow this road to the end where it turns left (Third Left) into Kitchener Road, the Ground is on the right and Please use the right hand side of the car park.

Some sat nav systems may direct you in to Brookscroft Road from Fulbourne Road do not use this route as a barrier across Brookscroft Road will prevent you reaching the stadium you must use the Chingford Road entrance into Brookscroft Road.

#### **Public Transport & Walking**





34, 97 215 or 357



 $\rightarrow$  3 mins

The nearest Station is **Walthamstow Central Railway Station** (Greater Anglia service or Victoria Underground line). Cross the road from the station to the Bus Station and take **London Transport bus 34** (towards Barnet), **97** (towards Chingford Station), **215** (towards Lee Valley Campsite) or **357** (towards Chingford Hatch).

Alight in Chingford Road at Cazenove Road stop opposite St John's Church. Cross the road into Brookscroft Road and continue to the end of the road and then turn left into Kitchener Road with the Ground is on the right.



#### **Admission**

Adults £7
Concessions and Children £3 (Children under 16 are free with a full paying adult)

**Programme** 

£1.50

## West Essex

Ground - Mayesbrook Park, Lodge Avenue, Dagenham, RM8 2JR

Telephone: 07855 924 686 Nickname: The Stags Founded: 1989

Ground Capacity: 2,500 (200 Seated)



#### **Driving to the Ground**



Take the exit road from the A13 at Becontree Heath onto the A1153 Lodge Avenue turn off and the ground approximately one mile down on the left.

#### **Public Transport & Walking**







 $\rightarrow$  10 mins

Train to **Upney Underground Station** on the District line, turn right into Upney lane then first right into the drive which will lead you into Mayesbrooke Park take the path to the lake a follow it in a clockwise over the bridge and walk across the football pitches and head towards the sports stadium come out on to Lodge Drive then take up the lane to the ground.

#### **Admission**

Adults £5
Concessions and Children £3

**Programme** 

£1.50

## **Woodford Town**

Ground - Broxbourne V&E Ground, Goff's Lane Cheshunt EN7 5QN

**Telephone** – 01992624281 **Nickname:** The Wood


Founded: 2007 (Mauritius Sports & Pennant FC)

**Capacity:** 6,000 (2,200 Seats) **Pitch Size:** 112 x 72 yards

#### **Driving Directions**



From the North and South Leave Junction 25 and from the north its third exit at the roundabout and from the south its first exit onto the A10 and at Albury Farm roundabout take the first exit go straight on at the next roundabout And at the next take the third exit and the entrance to the ground is 20 yards on the right



#### **Public Transport & Walking**

Train to **Cuffley Railway Station** then walk over to the bus stop outside the station and take the **Transport for London 242 Bus** to Rosedale Way in Cheshunt walk 3 minutes to the roundabout and the ground is on the right walk down few yards on Geoff Lane and turn right up the car park to the ground.

#### Admission

Adults £6 Concessions and Children £3

#### **Programme**

£1.00



This is Step 5 League leading to the Southern League Division One South or North Divisions

## **Ardley United**

Ground - The Playing Fields Oxford Road Ardley OX27 7NZ

Telephone - 07711 009198 Nickname: The United

Founded: 1945

**Capacity:** 1,100 (100 Seats)

First Colours: Sky blue Shirts, Sky Blue shorts and socks

Second Colours: Yellow Shirt, Red Shorts, red and yellow Socks

Programme: £2.00



Stand & Pavilion

#### **Driving to the Ground**



From the North take the M40 till junction 10 and at the end of the slip road and at the roundabout take the third exit then go straight on at the lights and at the next roundabout go straight onto the B430 and then take the first right and the ground is 10 yards on your right.



From the South take the M40 till junction 10 and at the end of the slip road take the first exit at the roundabout, cross the motorway keeping in the right hand lane follow signs for B430. Take the first right and the ground is 10 yards on the right.



**Main Stand** 









 $\rightarrow$  1 mins

Train to Bicester North Railway Station then walk up the Station Approach and then turn left into Buckingham Road, walk straight on at the roundabout and when you get to the old school just before the next roundabout cross the road and take a right into Bucknall Road then walk up to the new Brookside Primary School and take bus Heyfordian Travel 81 bus to the White Lion in Ardley its 1 minute to the ground.

Adults £6 Concessions and Children £1

## **Binfield**

Ground - Stubbs Farm Ground, Hill Farm Lane Binfield RG42 5NR

 $\rightarrow$  10 mins

**Telephone** - 01344 860822 Nickname: The Moles

Founded: 1892

**Capacity: 2,000 (100 Seats)** 

First Colours: Red Shirts, Red shorts and Red socks

Second Colours: Sky blue Shirts, Sky Blue shorts and socks

Programme: £2.00



**Main Stand** 

#### **Driving to the Ground**



From M4 Junction 10 then take A329 signposted Wokingham & Binfield, at roundabout take 1st exit. Go through 1st set of traffic lights, turn left at 2nd set opposite Travel Lodge. Follow road through village over two mini-roundabouts, at 'T' junction with church in front of you turn right. Take left filter road after 150 yards into Stubbs Lane. Ground is on left at end of short lane.



**Pavilion Side** 

#### **Public Transport & Walking**









**→** 18 mins

Train to **Bracknell Railway Station** then walk to the bus station and take the **Cortney Bus 150 or 151A Busses** to the Fox and Hounds in Binfield and walk up until you reach a "T" junction in front of All Saints Church then turn right, After 300 yards take the first left the ground is in front of you.

#### Admission

Adults £6 Concessions and Children £1

Ground - Kayte Lane, Bishops Cleeve, Cheltenham, GL52 3PD

**Main Telephone No:** 01242 676166

Founded: 1905

**Capacity:** 1,500 (100 Seated) Team Nickname: The Mitres

First Colours: Sky blue & Yellow Shirts, Sky Blue shorts and blue socks Second Colours: Green & Black Shirts, black shorts and Green socks

Programme: £2.00

#### **Driving to the Ground**



North .

Take Junction 10 on the M5 and head onto Tewksbury Road and at the roundabout at PC World take the first exit and continue on this road through one roundabouts to Newlands Park Lights go straight on into Southam Lane then first left into Kayte Lane and the ground is 800 yards on left.





Take Junction 11 on the M5 and at the roundabout take the third exit onto the A40 and at the second roundabout take the first exit and follow the road to the next roundabout beside PC World at that roundabout take the second exit onto Kingsditch Lane



Main Stand

Continue on this road through one roundabout to Newlands Park Lights go straight on into Southam Lane then first left into Kayte Lane and the ground is on the left after 800 yards.

#### **Public Transport & Walking**







→ 10 mins

From Cheltenham Spa Railway Station walk out to the entrance and take Stagecoach West Bus D from Cheltenham to Bishop's Cleeve, Smiths Industries Northbound (on Cheltenham Road) and its 18 minute walk to the ground by walking back 100 yards cross the road and walk down Kayte Lane for a mile and the ground is on the right. The other alternative is to take a taxi to the ground its £9.00

#### **Admission**

Adults £10 OAP's/Students £8 Under 16's £2

# Brimscombe & Thrupp

Ground - The Meadow London Road Brimscombe, Stroud GL5 2SH

Telephone: 07833 231464

Nickname: The Lilywhites

Founded: 1886 (Briscombe FC) merged with Thrupp FC in 1970

**Capacity:** 2,000 (160 Seats)

First Colours: Blue & White Shirts, Blue shorts and blue socks

Second Colours: Red & White Shirts, Red shorts and Red & White socks

Programme: £2.00



#### **Driving to the Ground**



#### North

Take the M5 come off at J13 (Stroud) follow the signs for Stroud and at the Roundabout (Services including Shell Garage on left) take the second exit, at the next roundabout go straight over (Stonehouse Court Hotel will be on the left), keep going straight until you come to Wycliffe School Roundabout take the third exit and follow the bypass all the way to Sainsbury's Roundabout, take the first exit then at the next roundabout take the third exit, go up the hill (B&Q) on the right.

At the lights turn left and follow the road (Clothiers Arms Public House on the right, that do really nice food if you are looking for somewhere to stop) at the next roundabout take the second exit all the way to another roundabout (Waitrose on left) where again you take the second exit, keep straight on that road (BP Garage on right then Bowbridge Arms pub on right after). Keep going straight and eventually you will see the ground on the right.



#### South

Take the M5 to Junction and join the M4 and take it to Junction 18 and at the roundabout take the first exit onto the A46 Bath Road and take it into Nailsworth then at the Clock Tower roundabout take the third exit into George Street and follow the road right onto The Ladder at Egyptian House and follow this road right up the hill, to Tom Long's Post at the end of that road turn at the end of the road take a left then right into Briscombe Hill and at the end take a right and follow the sign for Stroud and Thrupp the entrance to the ground is 50 yards on the left.

#### **Public Transport & Walking**









Train to **Stroud Railway Station** then walk two minutes over to Lloyds Bank and take the **Stagecoach Gloucester 64 Bus** to Brewery Lane London Road in Brimscombe and walk across the road to the ground.



Main Stand

#### **Admission**

Adults £6
Concessions and Children £1

## Burnham

Ground - Wymers Wood Road, Burnham, Bucks SL1 8JG

Telephone: 01628 668654

Founded: 1874

Capacity: 2,500 (300 Seated)
Team Nickname: The blues

#### **Driving to the Ground**





From junction 7 of the M4 you need to take a left turn at the roundabout onto the A4 (Signposted Maidenhead). You will go straight on through a set of traffic lights and when you reach a roundabout with a Sainsbury's Superstore on your left you turn right into Lent Rise Road.

Follow this road through the traffic lights, under the railway bridge, over the double mini roundabouts passing the petrol station on your right, past the Brickmakers Arms on the right,

past The Pheasant pub on your left, straight through the double roundabouts and then fork right into Wymers Wood Road. Look for the sign Pines Hotel. The entrance to the ground is 50 yards on the right after turning into Wymers Wood Road.



The new Stand at The Gore Ground





From junction 2 of the M40 follow the A355 to Slough and take a right turn onto the A4. When you reach the roundabout with M4 signposted to the left follow the directions above and it is not advisable to take any short cuts cross country from the M40(J2) as Dropmore Road is impassable for coaches or mini-buses as it has a height limit 13'3".

#### **Public Transport & Walking**





→ **26** mins

Take South Western train to **Burnham Railway Station** and walk up the lane then take a left and walk up the hill till the junction and take a slight left into Burnham Lane walk for about 600 yards at the lights walk straight on into Hog Fair Lane and continue on Britwell Road then continue on Gore Road at the end of the road at the double mini roundabout take a right into Taplow Road then about 30 yards down the road then take a right the ground is about 30 yards on the right.





→ 4 mins





→ 8 mins

Take South Western train to **Taplow Railway Station** walk out onto Bath Road and get the east bound **Cortney 53 bus** going to Wrexham Park Hospital and get off at the corner of Bredward Close and Gore Road and at the end of the road at the double mini roundabout take a right into Taplow Road then take the first right the ground is about 30 yards on the right.

#### Admission

£6 for Adults,

£3 for concessions

£2 for children or free if they come in with an Adult

## **Easington Sports**

**Ground** - Addison Road Banbury OX16 9DH **Telephone**: 01295 257006 / 07815 325905

Nickname: The Clan Founded: 1946

**Capacity:** 1,500 (100 Seats)



#### **Driving to the Ground**



**From North/South** M40 Leave M40 at Junction11, follow A422 to Banbury by taking the first exit or third exit at the roundabout from the north, Second roundabout then take A4260 to Adderbury and go through three sets of traffic lights, at top of the hill at T-junction turn left and then take the third right into Addison Road and the ground on left at end of road.

**From South West** from the A361 when entering Banbury take first right turning into Springfield Avenue after 'The Easington' PH and follow the road and take T-junction right into Grange Road, then first right into Addison Road and the ground on left at end of road.

#### **Public Transport/Walking**





→ 15 mins

Train to **Banbury Railway Station** come out of the main entrance and take a left then follow the road right over the river bridge then take a left and walk down to Horton Hospital then at the bottom of the road take a left onto Oxford Road then second right into Grange Road then

take the first left just past the church into Addison Road at the end take a left down the lane to the ground.

#### Admission

Adults £6

Concessions and Children £1

## **Fairford Town**

**Ground** - Cinder Lane Fairford GL7 4AX

Telephone - 01285 712071 Nickname: The Town

Founded: 1891

**Capacity:** 1,500 (160 Seats)

First Colours: Red & White Shirts, Red shorts and Red socks

Second Colours: Blue & White Shirts, Blue shorts and Blue & White socks

Programme: £2.00

#### **Driving to the Ground**



Take the A40 to Burford then from the west take the third exit and from the east take the first exit onto the A361 till Broughton Poggs take a right for Fyfield and then follow the road left into Lechlade Road and take A417 from Lechlade, then turn left down Cinder Lane 150 yards after 40 m.p.h. sign



#### **Public Transport & Walking**









**→ 10 mins** 

Train to **Swindon Railway Station** come out of the main entrance walk straight across the road then first right into Wellington Street then first left into Haydon Road at the light turn right Aylesbury Road and walk up to the Bus Station. Then from Stance 11 take the **Stagecoach West 7 bus** to Lechlade at the Bakery walk across the road then wait a few minutes and take the **Stagecoach West 77 bus** to London Road in Fairford then take the first left into Cinder Lane and the ground is at the bottom of it on the left.



#### **Admission**

Adults £6
Concessions and Children £1

## Flackwell Heath

Ground - Wilks Park Magpie Lane Heath End Road Flackwell Heath HP10 9EA

**Telephone** - 01628 523892 **Nickname:** The Heathens

Founded: 1907

**Capacity:** 2,000 (150 Seats)

#### **Driving to the Ground**



Take the M4 to junction 8/9, take the A404(M)/A308(M) exit to High Wycombe/Maidenhead and at the roundabout, take the second exit onto A308(M) heading to Maidenhead (Central) and at the next roundabout take the A308 first exit and go past the Esso Garage and at the next roundabout, take the second exit onto Braywick Road/A308 into Maidenhead and past the railway Station and at the light take the right filter and at the shopping centre roundabout take the first exit onto Castle Hill and at the next roundabout, take the third exit onto the A404 slip road to Wycombe/Marlow/Henley/M40/A4130.



The go straight on at the Bisham Abbey roundabout (Second Exit), then take the A4155 slip road exit towards Marlow/Bourne End then take the third exit onto Marlow Road go through Little Marlow and at the mini roundabout take the first exit and pass the Crooked Billet Public House (nice food and drinks) on Sheepridge Road and at the end of the road take a left and then take the first right into Magpie Lane and the entrance to the ground is on the left

#### **Public Transport & Walking**







→ 6 mins

Train to **High Wycombe Railway Station** then walk over the High Street stop R and get the **Carousel Purple Route 36 bus** to the Stag Pub then walk straight down Heath Road and at the the bend in the road at Bizzwash Laundrette take the left path and then take a left up between the houses on Magpie Lane to the ground

You can also take the **Carousel 35 Bus** from Stop R to Oakland Way then walk to the end and then take a left and then first left into Magpie Lane and then first left between the houses to the ground

#### **Admission**

Adults £6
Concessions and Children £1

#### **Programme**

£1.00

## Holmer Green

Ground - Airedale Park Holmer Green Sports Watchet Lane, Holmer Green, HP15 6UF

**Telephone -** 01494 711485 **Nickname:** The Greens

Founded: 1908

**Capacity: 2,000 (160 Seats)** 



#### **Driving to the Ground**



Take the M40 to Junction 4, take the A404 exit to High Wycombe/Marlow/Maidenhead then take the third exit on A404 Marlow Hill then go straight on at the mini roundabout then at Wycombe Abbey High School Roundabout take the first exit and then at the next mini roundabout take the second exit past the Police Station onto Victoria Road and continue on to Hazelmere and at the mini roundabout with Esso garage in fron take the first exit onto Holmer Green Road then at the next mini roundabout take the second exit into Sawpit Lane which becomes Watchet Lane the entrance to the ground is on the left after 700 yards park your car at the Sports Centre and walk up the lane to the ground.

#### **Public Transport**









→ 14 mins

Train to **Amersham Underground Station** on the Metropolitan Line then walk out to the bus stop and take **Carousel 1A Bus** to the Pond cross the road and take a right into Pond Road and at the end of the road take a left into Beech Tree Road past the British Legion then at Beech Tree Autos take a left and walk about 100 yards and cross the road to the ground.

#### **Admission Price**

£5 Adults £2 for OAP and Under 16

## Longlevens

Ground - Sawmills End, Saw Mills End Avenue, Barnwood, GL4 3DG

**Telephone:** 07526 958972

Nickname: Levens Founded: 1954

**Capacity: 1,000 (60 Seats)** 



#### **Driving to the Ground**



From the South take the M5 Gloucester exit junction 11a, and bear left onto A417 and at the roundabout take the second exit and continue on A417 for 800 yards and At the next roundabout take second exit (look for Coroner's Court sign) for 800 yards then turn left on Sawmills End (lbis Hotel/Coroner's Court). The ground is on the left just past the hotel. The pitch and changing rooms are located behind the lbis hotel and the same access road is used to locate the hotel and pitch.



From the North take the M5 Gloucester and exit junction 11 and at roundabout take third exit onto A40 for approx 2 miles and at the roundabout take second exit (A417) for 1 mile. At roundabout take third exit (look for Coroner's Court sign) for 800 yards then turn left on Sawmills End (lbis Hotel/Coroner's Court). The ground is on the left just past the hotel.

The pitch and changing rooms are located behind the Ibis hotel and the same access road is used to locate the hotel and pitch.



#### **Public Transport & Walking**







**→ 10 mins** 

Train to **Gloucester Railway Station** then walk 5 minutes over to Clarence Street Stop A by walking out to the Station Hotel walk straight across Burton Way into Burton Lane and at the roundabout take a right into Market Place then first left and go down to Primark and from that bus stop take the **Stagecoach in Gloucester 10 Bus** and get off at the Hazel Avenue at the Post Office then walk back to the roundabout then turn right and then take the first right at the Hotel Ibis and walk down Saw Mill End Avenue and the ground is on the left after 50 yards.

#### Admission

Adults £6 Concessions and Children £1

#### **Programme**

£1.00

## Lydney Town

Ground - Lydney Recreation Ground Swan Road Lydney GL15 5RU

Telephone: 01594 844523

Nickname: Town Founded: 1911

**Capacity:** 1,000 (90 Seats)



#### **Driving to the Ground**



Take junction 11 and then take the third exit and follow the signs for Gloucester on the A40and then third exit at the next roundabout and then third exit at Ten Pin Gloucester roundabout then straight on at the next two roundabout (second Exit) then take the first exit at the next roundabout (Signposted for Chepstow A48) then take a right into Highfield Road down Highfield Hill and into the town centre then take first left into Swan Road after second set of pelican lights and the ground at end of Swan Road.



Take the M4 then take the Slip road for the M48 then take junction 2 for Chepstow and at the roundabout take the third exit at the by-pass roundabout take Lydney Road into the town and go over railway crossing then take second right into Swan Road and the ground at end of Swan Road.

#### **Public Transport & Walking**





 $\rightarrow$  10 mins

Train to **Lydney Railway Station** from the station then walk up to the roundabout then take a left use the cycle footpath then cross the road and take first right walk up to the Cricket Pavilion on Swan Road then take the path round the cricket ground to the football ground on the left.

#### **Admission**

Adults £6 Concessions and Children £1

#### **Programme**

£1.00

## Reading City

Ground - Scours Lane Tilehurst Reading RG30 6AY

**Telephone** - 07918 880777

Nickname: City Founded: 2001

**Capacity: 2,000 (160 Seats)** 



#### **Driving to the Ground**



Come off Junction 12 of the M4 head along the A4 towards Reading, take a left onto Langley Hill and follow it all the way up onto Park Lane, continue onto School Road past the Tilehurst shops and then down onto Kentwood Hill. At the bottom of the hill take a right onto the Oxford Road towards Reading and just past the Waitrose Shop you need to take a left into an industrial estate and under the railway bridge and the ground will be in front of you to your right.

#### **Public Transport & Walking**







→ 6 mins

Train to **Reading Railway Station** then walk straight up to Friar Street, Stop FE and get **Reading Bus Sky blue 16** to Norcot, 781 Cold Store and its 6 minutes to the ground. You walk back and turn left into Scours Lane over the Railway Bridge and turn right and the end of the lane is the ground.

#### **Admission**

Adults £6
Concessions and Children £1

#### **Programme**

£1.00

# Royal Wootton Bassett Town

Ground - Gerard Buxton Sports Ground, Brinkworth Road, Royal Wootton Bassett, SN4

8DS

**Telephone**: 01793 853880 **Nickname**: The Basset

Founded: 1882

**Capacity: 2,000 (100 Seats)** 



#### **Driving to the Ground**



On entering Wootton Bassett from Junction 16 M4, take second exit off second roundabout near Prince of Wales Pub. The sports ground is about 400 yards on the right.

#### **Public Transport & Walking**









Train to Chippenham Railway Station come out of the main entrance walk and take the Stagecoach West 55 bus to Kingsley Avenue then take a left and right then take a left at the Prince of Wales pub and the ground is 12 mins on the left.

From the West take train to Swindon then a 12 minute walk to Catherine Street by coming out of the main entrance and turn right and walk down Station Road and Holbrook house take a right into Holbrook Lane then right into Holbrook Road and just before the Davinci pub take the **Stagecoach West 55 bus** to Maple Drive then walk back to the Prince of Wales pub then take a left and the ground is 10 mins on the left.

#### Admission

Adults £6
Concessions and Children £1

#### **Programme**

£1.00

## **Shrivenham**

Ground - Barrington Recreation Ground off Highworth Road Shrivenham SN6 8BJ

Telephone - 07767 371414

Nickname: Shivery Founded: 1900

Capacity: 1,000 (60 Seats)



#### **Driving to the Ground**



Take the M4 to junction 15 take the first exit from the west and third for the east onto the A419 and then take the next slip road and take the second exit at the roundabout and then third at the main roundabout and then take the second roundabout at Sainsbury then take a right for Shiverham B4000 (watch this is very busy) and drive through village turn into Highworth Road, ground is on right, parking is before the ground on the left Martens Road, No parking allowed by the ground.

#### **Public Transport & Walking**







→ 10 mins

Train to **Oxford Railway Station** then walk over to the City Centre, Frideswide Square, Stop R9 then **Stagecoach 66 bus** to Townsend Road Shiverham. Walk up Townsend Road and take a left into Highworth Road past the cricket ground on the right then first right up to the ground

#### **Admission**

Adults £6
Concessions and Children £1

#### **Programme**

£1.00

## **Tuffley Rovers**

Ground - Glenvun Park, Lower Tuffley Lane, Tuffley GL2 5DE

**Telephone**: 07545 492261

Nickname: Rovers Founded: 1929

**Capacity:** 2,000 (200 Seats)

#### **Driving to the Ground**



#### South & North

From M5 Junction 12, head towards Gloucester for a short distance on the B4008 down to a roundabout adjacent to a small service area and at this roundabout take the second exit A38 (dual carriageway) towards Gloucester (Quedgeley By-Pass). After 800 yards you will reach another roundabout (Waterwells) with a Holiday Inn on your right then take the first exit continuing along the A38 on towards Gloucester past another new junction to new housing estate (Kingsway - traffic light controlled) until you reach a large traffic light junction at the end of the dual carriageway (approx 1.5 miles).



At these lights continue straight over ignoring sign for Tuffley to the right and once through this first set of lights keep to the right and keep in the right filter lane to the next lights then turn right here and head towards City Centre and Historic Docks along the Old Bristol Road. Just after the newly shaped road straightens along the old road take the turning right in to Lower Tuffley Lane (McDonalds Drive-Thru on corner).

#### West

Take junction 15 on the M4 and take the third exit onto the A419 till South Cerney take the right fork onto the A417 go straight on at the next roundabout (second Exit) and then at the Air Ballon roundabout take the first exit then take the second exit at Zoons roundabout then second exit at the next the next two roundabouts then at Finalay Community School roundabout take the third exit and C&G roundabout take the second exit and head for Tuffley along the Gloucester ring road to Cole Avenue. At lights turn right towards City Centre and take right turn immediately after Mc Donalds restaurant (Lower Tuffley Lane).

Continue along Lower Tuffley Lane (now a cul-de-sac) almost to the end and the entrance to the ground is on the left through a gateway directly after the commercial premises of Marshall Langston and opposite a large transport depot.

Then from all directions you should you should continue along Lower Tuffley Lane (now culde-sac) almost to the end and the entrance to the ground is on the left through a gateway directly after the commercial premises of Marshall Langston and opposite a large transport depot.

#### **Public Transport & Walking**







 $\rightarrow$  10 mins

Train to **Gloucester Railway Station** then come out of the main entrance and at bus stop F take the **Stagecoach in Gloucester 60** and get of at McDonalds on the Bristol Road then turn left and continue along Lower Tuffley Lane and the entrance to the ground is on the right through a gateway directly before the commercial premises of Marshall Langston and opposite a large transport depot and walk it up to the pitch.

#### **Admission**

Adults £6

Concessions and Children £1

#### **Programme**

£1.00

## Virginia Water

Ground: Stag Meadow Street Leonards Road Windsor SL4 3DR

**Telephone**: (01753) 860656 **Nickname**: The Water

Founded: 1900

**Capacity:** 4,500 (450 Seats)



#### **Driving to the Ground**



Exit M4 at Junction 6 follow signs for Windsor and then take the third exit from the east and first exit from the west at the roundabout now on Royal Windsor Way relief road (A355/A322) then continue down this road over the River Thames and the flyover, until reaching a very large roundabout then take the third exit into Imperial Road (signposted M3, Ascot and Legoland) until reaching T Junction with traffic lights then turn left at lights into St Leonards Road and after approx. a quarter of a mile take a right where the PREMIER (bright YELLOW signage) shop is the ground entrance/car park is 200 metres on St. Leonards Road

#### **Public Transport & Walking**







 $\rightarrow$  4 mins

Trains run directly to **Windsor and Eton Central Railway Station** change at Slough for the Branch-Line. Then come out the main entrance and turn left on to Dachet Road and at the Bel and Dragon turn right into Thames Road and walk up to the Theatre Royal and across take the 700 Green Line bus to Stag Meadow the entrance of the ground is on the left take the road on the left past the cemetery up the lane to the ground.







→ 4 mins

You can alternatively get the train to **Maidenhead Railway Station** if you are coming from the east and then walk down cross the road and from the stop under the railway bridge on Braywick Road take the **Courtney 16 bus** to Stag Meadow the entrance of the ground is on the left take the road on the left past the cemetery up the lane to the ground.

#### Admission

Adults £6

Concessions and Children £1

#### **Programme**

£1.00

## Westfields

Ground - 'All pay-park' Widemarsh Common, Grandstand Road, Hereford HR4 9NA

**Telephone**: 07860-410548

Founded: 1966

Capacity: 2,000 (100 Seated) Team Nickname: The Field Ground Opened: 2003

County Football Association: Herefordshire Football Association

Club Website Address -- www.westfieldsfc.co.uk

Club Twitter Account - @westfieldsfc1

#### **Public Transport and Walking**





Take the West Midlands or GWR trains to **Hereford Railway Station** come out of the station onto Barrs Court Road turn Left and follow the road for just over 200yards and turn left into College Road at the mini roundabout then first right after crossing the bridge then first left at the shopping centre then at the roundabout take a right past The Heart of Oak pub and the ground is on the Hereford Racecourse in front of the grandstand.



#### **Admission**

Adults £5 Concessions/ U16 £2.50

## Windsor

Ground - Stag Meadow St. Leonards Road Windsor SL4 3DR

**Telephone**: (01753) 860656 **Nickname:** The Royalists


Founded: 2011

**Capacity:** 4,500 (450 Seats)

#### **Driving to the Ground**



Exit M4 at Junction 6 follow signs for Windsor and then take the third exit from the east and first exit from the west at the roundabout now on Royal Windsor Way relief road (A355/A322) then continue down this road over the River Thames and the flyover, until reaching a very large roundabout then take the third exit into Imperial Road (signposted M3, Ascot and Legoland) until reaching T Junction with traffic lights then turn left at lights into St Leonards Road and after approx. a quarter of a mile take a right where the PREMIER (bright YELLOW signage) shop is the ground entrance/car park is 200 metres on St. Leonards Road



#### **Public Transport**







→ 4 mins

Trains run directly to **Windsor and Eton Central Railway Station** change at Slough for the Branch-Line. Then come out the main entrance and turn left on to Dachet Road and at the Bel and Dragon turn right into Thames Road and walk up to the Theatre Royal and across take the 700 Green Line bus to Stag Meadow the entrance of the ground is on the left take the road on the left past the cemetery up the lane to the ground.









→ 4 mins

You can alternatively get the train to **Maidenhead Railway Station** if you are coming from the east and then walk down cross the road and from the stop under the railway bridge on

Braywick Road take the **Courtney 16 bus** to Stag Meadow the entrance of the ground is on the left take the road on the left past the cemetery up the lane to the ground.

#### Admission

£6 for Adults,

£3 for concessions

£2 for children or free if they come in with an Adult

#### **Programmes**

£2.00



Promotion to Hellenic Premier Division

## **AFC Aldermaston**

Ground - AWE Recreational Society Aldermaston Road Tadley RG7 4PR

**Telephone**: 01189 824454 **Nickname**: The Atoms

Founded: 1952

Capacity: 1,500 (50 Seats)



#### **Driving to the Ground**



From the A4 at Padworth, take A340 (Aldermaston/Tadley) to Calleva Park Roundabout then take first left on A340, and then take next left at mini roundabout into AWE West Gate then follow the signs for Aldermaston Recreational Society and the car park directly ahead. Enter ground through gate at end of car park and the ground is on right hand side.



#### **Public Transport**











→ 8 mins

Train to **Basingstoke Railway Station** and then at the forecourt outside the main entrance take the **Stagecoach South 2 Bus** for Portway from Stop Y and take it to Furze Road on Burnham Road in Baughurst then it's a 8 minute walk to the ground you walk back along Burnham Road then take a right into Aldermaston Road then first left and the entrance ground is just after the second on the right behind the trees.

#### Admission

Adults £5

Concessions and Children £1 or free with Adult

#### **Programme**

Free with entrance to the ground

## Abingdon Town

Ground - Culham Road, Abingdon OX14 3HP

**Telephone**: 07585 443656 **Nickname**: The Abbotts

Founded: 1870

**Capacity:** 1,500 (150 Seats)

#### **Driving to the Ground**



#### South

Take the A34 to Abingdon then take the sign for A415 for Abingdon and Whitney and at the roundabout take the third exit onto Marcham Road and at Mc Donalds take the second exit at the roundabout and at the mini roundabout go straight on into Ock Street then at the lights take a left into Stratton Way and at the lights take the right filter with Hocken LLP solicitors in front of you then turn right into Stret Street then follow the signs for Culham, go over bridge, ground is 300 yards on right.



#### North

Take the M40 to junction 9 then at the roundabout take the third exit and take the A34 then just past Oxford take the A4183 for Abingdon Business Park then at the end of the slip road take a left onto Oxford Road and take the second exit at the next roundabout into you take a left in Street at the lights then follow the signs for Culham, go over bridge, ground is 300 yards on right.



#### **Public Transport**



Take the train to Oxford Railway Station and then from Stop R2 take the Stagecoach in Oxfordshire 1 Bus to Speedwell Street then walk to the end of the street then cross the road and walk to the Police Station Stop P1 and take the Oxford Bus company X3 bus to

High Street in Abingdon then walk back and turn right and walk down Bridge Street go over bridge, ground is 300 yards on right.

## **Abingdon United**

Ground: Northcourt Road, Abingdon, OX14 1PL

**Telephone**: 01235 203203

Nickname: The U Founded: 1946

**Capacity:** 2,000 (160 Seats)



#### **Driving to the Ground**



Take Junction 9 of the M40 and take the A41 to Oxford and take the Southern By-pass to Abingdon then leave the A34 at Abingdon then take a left into Oxford Road and the ground is on the right at first set of traffic lights.



From the A34 follow the signs for the Abingdon Town Centre and then at the lights turn right onto the Oxford Road and the ground is on left after one mile.

#### **Public Transport & Walking**







**→ 10** mins

Train to **Radley Railway Station** then walk down to the bus stop and take the **Oxford Bus Company 35 bus** to Radley Road and Norman Avenue then walk ten minutes to the ground.

When you get off the bus turn left into Norman Avenue and walk up to the end then turn right into Oxford Road and take the second on your left just past the Boundary House pub at the lights into Northcourt Road the ground is on the left within 3 yards

#### Admission

Adults £6
Concessions and Children £1

**Programme** 

£1.00

## **Chavley Sports**

Ground - Arbour Park Stoke Road Slough, SL2 5AY

**Telephone**: 07768 010760 **Nickname**: The Stabmonks

Founded: 1882

**Capacity:** 3,500 (200 Seats)

#### **Driving to the Ground**



From the M4 take exit at Junction 6 and then head towards Slough on theA355, go straight through roundabout until you reach main set of lights. (A4) then turn right and head East towards Slough Town Centre on the A4 for approx. 2 miles. At main set of lights turn left onto B416 signposted for slough cemetery & crematorium then follow this road you will go through several sets of lights an Arbour Park will be on your right.





From the M40 exit at Junction 2 and follow the A355 towards Slough and then take a left turn onto Parish Lane at The Indian Courtyard Restaurant and follow this road until it ends, turn right onto Windsor Road (B416) and follow this road until you reach a mini roundabout, take the second exit towards Slough Cemetery & Crematorium with Arbour Park will be on your left.

#### **Public Transport & Walking**







Take the GWR train to **Slough Railway Station** then turn right out of the station and walk a 100 yards to the Bus Station and from bay 13 take the **Redline WP1 bus** to Stoke Road at Calf Lane then a walk to the ground on your right

#### **Admission**

£6 for Adults,

£3 for concessions

£2 for children or free if they come in with an Adult

#### **Programmes**

£1.00

### Chinnor

Ground - Whites Field Next to Mill Lane Community School Mill Lane Chinnor OX39 4RF

Telephone: 01844 350049

Nickname: The Biz Founded: 1884

Capacity: 1,500 (40 Seats)



#### **Driving to the Ground**



Leave the M40 at Junction 6 and from the north turn left and from south turn right & follow the B4009 sign posted Princes Risborough and after three miles you will enter Chinnor then turn left at The Crown Pub roundabout & the ground is 400 yards on the right opposite the Black Boy Pub with a small car park.

#### Public Transport & Walking





→ 11 mins





→ 11 mins

Take the Chiltern Railways train to **High Wycombe Railway Station** then walk 11 minutes to the bus station by go to the end of the Station Lane turn left cross the road first right into Castle Street then walk straight past the church and take a slight left into Church Street and walk to the end go through the Eden Centre to the Bus Station and from bay 18 take the **Carousel 40 bus** to Thame Road Shops in Chinnor and its walk back to the crossroads and take a right the ground is on the right after 100 yards across from the Black Boy pub.

#### **Admission**

Adults £6
Concessions and Children £1

#### **Programme**

£2.00 from the bar

## Holyport

Ground - Summerleaze Village, Holyport SL6 8SP

Telephone: 07702 369708/ 07786 167949

Nickname: The Port Founded: 1934

**Capacity:** 1,500 (70 Seats)

#### **Driving to the Ground**



Take the A404 to Bisham Abbey Roundabout and from the south take the third exit and from the north take the first exit onto the A308 and then take first left at the Fuzz Pratt Secondary School into Gardener Road (B4447) towards Cookham after 400 yards turn right into Ray Mill Road West, at the T-junction turn left into Blackamoor Lane and as road bends sharply you will see the entrance to the ground on left, signposted Holyport FC.

Please observe speed limit down track to the ground and please note a new electric gate has been installed at the entrance to Summerleaze, it will automatically open upon approach on match days.



#### **Public Transport/Walking**





**→ 26 mins** 

Train to **Maidenhead Railway Station** then 26 minutes' walk to the ground just under 2 miles. Walk out of the approach turn left and at the roundabout head the the Bell pub and walk up Queens Street past the The Greyhound, The Honeypot and Noctors (all good food and pints) Walk straight on up Queen Street after the cross walk on up past the The Hand and Flowers pub and at the top go straight on into Market Street following the sign for the leisure centre at Thomson travel past the Vine pub. Take the underpass at the roundabout and walk straight on into Cookham Road after 400 yards turn right into Ray Mill Road West, at the T-junction turn left into Blackamoor Lane. As road bends sharply you will see the entrance to the ground on left, currently marked Holyport FC & North Maidenhead CC.





 $\rightarrow$  14 mins

The Alternative is to take the train to **Fuzz Platt Railway Station** which has a hourly service as there are no buses go to the ground this is a fourteen minute walk to the ground. You walk up to Harrow Lane then turn right then at the mini roundabout cross the road turn right and then take first left into Moor Lane and continue into Town Moor Lane then you will see the sign for Town Moor take the path right across the moor this will take you onto Blackmoor Lane then take the path on the left and follow it left for the football ground.

#### Admission

Adults £6
Concessions and Children £1

#### **Programme**

£1.00

# Langley

Ground - Kederminster Park Reddington Drive Langley SL3 7QD

**Telephone**: 07879483633

Nickname: Ley Founded: 1930

Capacity: 1,500 (70Seated)



#### **Driving to the Ground**



From the M25 take junction 5 then first exit at the roundabout from the west and third exit from the East onto the London Road then first right keeping in the two rights lanes into the High Street and then at the White Horse pub take a left into Trelawney Avenue and just before Langley library takea left into Wilford Avenue then the ground is at the top of the road takea right and park and the turnstiles are on the left.

#### **Public Transport & Walking**







 $\rightarrow$  5 mins

Take the train to **Slough Railway Station** and then walk down to stop C in Wellington Street then take the **Green Line 707 bus** to Drake Avenue then walk straight through the hedge and walk up to the ground.

#### **Admission**

Adults £6
Concessions and Children £1

#### **Programme**

£1.00

# Long Creddon

Ground - Court, Farm Place Ground, Marsh Lane, Marston, Oxford, OX3 0NQ

Telephone: 01242 584134 Nickname: The Green Founded: 1883

**Capacity:** 2,500 (529 Seats)



#### **Driving to the Ground**



#### From the North:

Leave the M40 at Junction 9 and take the A34 towards Oxford. Follow the A34 for seven miles until you reach the A44/A40 turn off. Leave the A34 and at the roundabout take the ring road towards London (A40)/Oxford. At the next roundabout take the second exit continuing along the ring road, which is now the A40 in the direction of London. Proceed along the A40 for two miles and then and then leave and take the slip road signposted Marston and Hospital. Follow the slip road aroung and over the A40 and this brings you onto Marsh Lane. The entrance to the stadium is just down on the left.

#### From the South:

Leave the M40 at Junction 8 and take the A40 towards Oxford. Follow the A40 for seven miles and then leave and take the slip road signposted Marston and Hospital. At the top of the slip raod turn left towards City Centre and Marston. You are now on Marsh Lane, the entrance to the stadium is just down on the left.

#### **Public Transport & Walking**









→ 10 mins

Take the train to **Oxford Railway Station** then take either the 14 or 14A to Cherwell Drive, which is a 10 minute walk from the ground. Then walk back and cross the road and turn left into Elms Drive and follow it o the end and then take a left into Marsh Lane and then take a right for the entrance to Court Place and then follow the road left to the ground past the sports centre.

#### Admission

Adults £6

Concessions and Children £1

#### **Programme**

£1.00

### Milton United

Ground - Potash Lane Milton Heights OX13 6AG

Telephone: 01235 832999

Nickname: The Miltonians or Militia

Founded: 1909

**Capacity:** 1,300 (100 Seats)

#### **Driving to the Ground**



From the south take junction 13 of M4 and take the first left and then exit A34 at Milton, then take A4130 towards Wantage approximately 200 metres turn first left then right into Milton Hill with the ground 400 metres on the left.

From the North take the signs for the A4130 at the lights and take the third exit at the roundabout pass Mc Donals onto the A4130 onto the A4130 towards Wantage approximately 200 metres turn first left then right into Milton Hill with the ground 400 metres on the left.



#### **Public Transport & Walking**



Train to **Didcot Parkway Railway Station** then walk out take the **Thames Travel X2 bus** from stop R1 to Milton Heights Turn then walk back turn right into Trenchard Lane then first right into Milton Hill with the ground 400 metres on the left.

#### **Admission**

Adults £6
Concessions and Children £1

#### **Programme**

£1.00

# Penn & Tylers Green

Ground - French School Meadows Elm Road Penn HP10 8LF

Telephone: 01494 815346 Nickname: The Penn Founded: 1905

**Capacity:** 2,500 (100 Seats)

#### **Driving to the Ground**



**From North and West** - M40 to High Wycombe leave at Junction 4 and then follow A404 to Amersham, via Wycombe. Stay on A404 up the hill past railway station for approx. three

miles and at Hazlemere Crossroads turn right onto the B474 signposted to Penn and Beaconsfield. Continue for approx. for about one mile and after the crossroads, coming out of the dip, the ground is on the left.





From East & South - Take the M40 then leave at Junction 2 and take the third exit at the roundabout and then the first exit road signposted Beaconsfield. Then at the next roundabout take the first exit and at the Saracen Pub roundabout take the third exit onto the B474 and follow the road through Penn towards Hazlemere, pass the pond on green (left) and Red Lion Pub (right) and entrance to ground is on the right had side.



#### Public Transport/Walking









→ 5 mins

Take Great Western Railways or Chiltern Rail Train to **High Wycombe Railway Station** walk over to the stop outside the station walk across to the bus stop then take the **Arriva in Bedfordshire 31 bus** from Stop V to The Pond in Penn then walk back take a left into The Elm then take first left up the lane to the ground.

#### Admission

Adults £6

Concessions and Children £1

#### **Programme**

£1.00

### Risborough Rangers

Ground - BEP & Windsor Horsendon Lane Horsendon Princes Risborough HP27 9NE

Main Telephone No: 07855 958236

Nickname: borough Founded: 1971

Capacity: 2,000 (50 Seated)

First Colours: Red Shirts, Red shorts and Red socks

Second Colours: White Shirts, Black shorts and Black & White socks

Programme: £2.00



#### **Public Transport**



The ground is beside **Princes Risborough Railway Station** but you have now to walk up Station Approach then right into Station Road and the right into Picts Road (because some idiot built a house across the path that lead to station directly from Chandlers Lane to the car

park which puts 5 minutes to the walk) at the end of Picts Road take a left over the railway Bridge then turn right and walk down to the ground

#### **Admission Price**

£5 Adults £2 for OAP and Under 16

# Thame Rangers

Ground - The ASM Stadium, Meadow View Park, Tythrop Way, Thame, OX9 3RN

**Telephone** - 01844 214401

Founded: 1883

Capacity: 2,800 (400 Seated)
Team Nickname: United

#### **Driving to the Ground**



From the North and south take junction 8A on the M40 from the south at the roundabout take the third exit and at the next roundabout as from the north take the second exit at the roundabout onto the A418 and at the next roundabout take the first exit and at the next roundabout take the third exit and the ground is on the left after 50yards



#### Public Transport & Walking







→ 5 mins

Take the Chiltern Rail Train to **Haddenham & Thame Parkway Rail Station** then **Arriva in Bedfordshire Sapphire 280 Bus** to Aylesbury Road and Queens Close from there walk back and on the right is a path that will take you to Roundhead Avenue at the end take a left

and at the main road take a right then cross the road and take first left and walk up to the ground.

#### **Admission**

Adults £8
Concessions and Children £2

#### Programme

£1.00

# Wallingford Town

Ground: Wallingford Sports Park, Hithercroft Road, Wallingford OX10 9RB

**Telephone**: 07876 805679 **Nickname**: The Wally or Town

Founded: 1922

**Capacity:** 2,500 (100 Seats)

#### **Driving to the Ground**



From North South and East take the M40 and take the third exit from North, South and East onto the B4009 and take the sign for Lewknor and RAF Benson and at the end of the road in Wallington take a right to keep on the B4009 and follow the road left and in Benson at the library take the road left (if you pass the three horses you will have to back track) into Church Road.

At the junction take a left onto the B4074 then at the little gables roundabout take the third exit then take the second exit at the next roundabout then straight on at the next two roundabouts the first exit at the Hithercroft Road roundabout (signposted Hithercroft Industrial Estate) with the ground 200 yards on left.



From the West take the A417 then take a left for Stewarton then at the T Junction turn left onto the A4130 and at the first roundabout take the third exit to keep on the A4130 then go straight on at the next two roundabouts passing Didcot Parkway Station and at the next roundabout take the first exit then third exit at the next roundabout and straight at the next roundabout pass the Golf Club (On the Left) and continue to the High Street Roundabout where you take the third exit for Reading taking Ring Road go along Calvin Thomas Way and third exit roundabout (Sports club on the left) onto Hithercroft Road with the ground on left 200 yards on left.



#### Public Transport & Walking







→ 2 mins

Train to **Didcot Parkway Railway Station** and then from Stop R3 at the Station take the **Thames Travel X2 bus** to Moose Winter Way and it's a one minute walk to the ground

#### **Admission**

£5 for Adults,

£1 for concessions

£1 for children or free if they come in with an Adult

#### **Programmes**

£2.00

# Wokingham and Elmbrook

Ground - Larges Lane Football Stadium, Larges Lane Bracknell, RG12 9AN

**Telephone**: 01189 780209

Founded: 1875 (Merged with Elmbrook in 2004)

Capacity: 2,000 (150 Seated)
Team Nickname: The Satsumas

#### **Driving Directions**

From The M4



Take the M4 to Junction 10 then take the A329M (Signposted Wokingham & Bracknell) and

then follow the road for 5 miles over the roundabout pass the Southern industrial estate (Waitrose etc.) on the right to a second roundabout with traffic lights then go straight over and follow signposts for the M3. At the next roundabout take the first exit, and then at the following roundabout take the third exit, which is the Church Road dual carriageway. This brings you to another roundabout (Bracknell & Wokingham College on the right; the Old Manor PH on the left), take the fifth exit (Ascot – A329). Go down the hill along the dual carriageway (London Road) to the next roundabout and take the fourth exit back up the carriageway (London Road) and Larges Lane is the last left turn before reaching roundabout again with the ground is 200 yards up on the right.



#### Via The M3

Take the M3 to J3 and take the A322 dual carriageway (Signposted Bracknell) and then follow the signs to Bracknell for 3 miles. Go straight over the roundabout (Coral Reef on left) and then after quarter of a mile go straight through the traffic lights (Hilton Hotel on left) and after another quarter of a mile go straight over a third roundabout outside Bracknell Sports Centre and then follow up to next roundabout and take the third exit up the dual carriageway. Then follow directions (as for the M4 above).

#### Via the M25



Take the M25 to Junction 13 and take the A30 for Basingstoke and The West. After Egham Hill for two miles, you reach the A329 to Ascot and Bracknell (turn right off the A30; Wentworth Golf Course on left).

Follow the signs to Ascot and Bracknell (A329). Go through Ascot; straight across the roundabout just after High Street and racecourse (second exit), across a mini-roundabout (Mercedes dealership on right) and go to the next roundabout (the Running Horse pub on the right). Take the second exit to the next roundabout, straight across (2nd exit) onto dual-carriageway (London Road). Larges Lane is the last left turn before you reach the next roundabout and the ground is 200 yards up on the right.

#### **Public Transport & Walking**





→ 12 mins

Take Southern Trains to **Bracknell Railway Station** form London Waterloo or from Reading come out of the station and turn right onto Market street and walk up to the roundabout take a left and walk up to the next roundabout cross the road then take the first right into London Road then walk a few yards past the College and take a right into Larges Lane and the ground is 200 yards up on the right.

#### **Admission**

Adults £6
Concessions and Children £1

#### **Programme**

£1.00

# **Woodley United**

Ground - Scours Lane Tilehurst Reading RG30 6AY

**Telephone** - 0118 9453555 **Nickname**: The Royalists

Founded: 1904 (Merged with Hammers and United in 2014)

**Capacity:** 2,000 (150 Seats)



#### **Driving to the Ground**



Come off Junction 12 of the M4 head along the A4 towards Reading, take a left onto Langley Hill and follow it all the way up onto Park Lane, continue onto School Road past the Tilehurst

shops and then down onto Kentwood Hill. At the bottom of the hill take a right onto the Oxford Road towards Reading and just past the Waitrose Shop you need to take a left into an industrial estate and under the railway bridge and the ground will be in front of you to your right.

#### **Public Transport & Walking**







 $\rightarrow$  6 mins

Train to **Reading Railway Station** then walk straight up to Friar Street, Stop FE and get **Reading Bus Sky blue 16** to Norcot, 781 Cold Store and its 6 minutes to the ground. You walk back and turn left into Scours Lane over the Railway Bridge and turn right and the end of the lane is the ground.

#### **Admission**

Adults £6

Concessions and Children £1

#### **Programme**

£1.00

Includes Didcot Town Reserves and Kidlington Development



Promotion to Hellenic Premier Division level 5 Pyramid Level 9

### **Bourton Rovers**

Ground – The Rise Ground, Rissington Road, Bourton-on-the-Water GL54 2FB

**Telephone**: 01451 821977 **Nickname**: The Wee Rovers

Founded: 1964

**Capacity:** 1,500 (50 Seats)



#### **Driving to the Ground**



From the M4 take junction 11 then follow the road onto the A417 from the west take the second junction from the east take the first exit. Then at the Air Balloon public take the first exit onto the A436 straight on at the next and then third exit onto the A436 then at the lights turn right onto the A40 then at the first roundabout take the first exit onto the A429 then as you cross the bridge into the village take a right into Landsdowne Road and continue up the High Street then go straight on at the junction then just past Birdland (on your right) take the first left up a narrow lane passed the tennis courts to the ground which they share with the cricket club.

#### **Public Transport & Walking**









801

 $\rightarrow$  11 mins

Take the train to Cheltenham Spa Railway Station then walk over and take the Stagecoach E, 93,94 to the Wells Bus Station then take the Pullmans Coaches 801 to the Edinburgh Woollen Mill shop in Bourton-on-the-Water then walk straight on cross the road pass Birdland and then coming to sandstones houses take a left up the lane passed the tennis courts to the ground.

#### Admission

Adults £6
Concessions and Children £1

#### **Programme**

£1.00

### Clanfield

Ground - Peel Park Radcot Road Clanfield OX18 2ST

Telephone: 01367 810314 Nickname: The Field Founded: 1890

**Capacity:** 2,000 (150 Seats)



#### **Driving to the Ground**



From the East take the A417 to Faringdon and at the cricket roundabout before you enter Faringdon take the second exit onto the A420 then take the first left into London Street then at the Bell Public House take a right into Church Road and follow it round right and then take a left at the Sign for Whitney, Radcot and Clanfield A4095 and the ground is three miles on the left just before you enter the village.

From the North and West take the A40 to Burford Roundabout then take the third exit onto the A361 and about two miles down the road take the sign for Kencot and at the village crossroads take a left onto the B4477 and at the T junction take a right and go through Alvescot and go through Clanfield and the ground is on the right as you leave the village.

#### **Public Transport & Walking**



Train to **Oxford Railway Station** then walk out on to Fireside Avenue and cross the road and from Stop R8 take the **Stagecoach in the West and Oxfordshire S1 bus** to Hollyway Road in Witney then take the **Stagecoach in the West and Oxfordshire 19 bus** to opposite the Carter Institute in Clanfield and walk straight down Main Street and the ground is on the right at the end of the village

#### Admission

Adults £6

Concessions and Children £1

#### **Programme**

£1.00

### Hereford Lads Club

Ground - Widemarsh Common County Ground, Hereford HR4 9NA

**Telephone**: 01432 267127

Founded: 1925

Capacity: 2,000 (70 Seated)
Team Nickname: The Lads

#### **Public Transport & Walking**



Train to **Hereford Railway Station** then out of the main entrance to the top of the Station Approach and the turn right onto Commercial Road then first right through the park into Canal Road and at the top and then take a left then right into Coningsby Road and walk to the end take a right into Widemarsh Road go up to the Honda Dealership and turn left into Priory Road and at the new houses go straight on down the path across the old railway and the path leads you to the ground which is on your right.



#### Admission

Adults £4, OAPs Concessions: £2

(FA Cup & Vase Adults £5, Concessions £2.50)

# Hereford Pegasus Juniors

Ground - Old School Lane Hereford HR1 1EX

**Telephone**: 01889 564347

Founded: 1955

Capacity: 2,000 (100 Seated)
Team Nickname: Redmen



#### **Driving to the Ground**



From the M5 Junction 7 and from the South first exit from the North third exit then first exit at the next roundabout onto Crockbarrow Way (Worcester By-Pass) and go through four roundabouts then at the fifth take the first exit and head for Hereford and go straight on at two roundabouts and past Pegasus Junior ground and take a left into Old Scholl Lane the entrance to the ground is on the left before the houses

#### **Public Transport & Walking**





→ **28 mins** 

Train to **Hereford Railway Station** then walk out of the main entrance turn left walk down to the mini roundabout then take a right at the T-Junction turn left into Commercial Road cross over the railway bridge and take a left into Barrs Court Road and walk up to the mini roundabout and take a right cross the road and first left into Kingsway at the end at the T-Junction take a left use the footpath bridge over the railway into Old School Lane the ground is 200 yards on the right

#### **Admission**

Adults £4,

OAPs and Concessions: £2

# Malmesbury Victoria

Ground - Flying Monk Ground Gloucester Road Malmesbury SN16 0AJ

**Telephone**: 07825172500 **Nickname**: The Royalists

Founded: 1898

Capacity: 1,500 (50 Seats)



#### **Driving to the Ground**



At M4 Junction 17, take A429 to Cirencester, at Priory roundabout take second exit and then at the Wychurch roundabout take second exit, after 500 yards at roundabout, take first exit B4014, after half a mile at roundabout take first exit towards town centre, at bottom of hill are two mini roundabouts with Co-op on right, club is behind Co-op and entrance is via lane

opposite bus stop. Please enter with caution as this entrance is narrow and used by the general public

#### **Public Transport & Walking**



Train Chippenham Railway Station and walk out and take the northbound Coachstyle 92 Bus to Malmesbury Cross at St Dennis Lane from there walk up Amanda tearoom (Good grub) then turn left and follow the road and take second right into Gloucester Road past the College and over the river bridge the ground is on the left.

#### Admission

Adults £5 OAP's/Students £3 Under 16's £2

### **Malvern Town**

Ground - Langland Stadium Langland Avenue Great Malvern WR14 2EQ

**Telephone**: 01905 674068

Founded: 1946

Capacity: 2,500 (130 Seated)
Team Nickname: Hillsiders



#### **Public Transport & Walking**









**→ 3** 

Train to **Worcester Foregate Street Rail Station** then walk four minutes to Worcester Bus Station by come out of the main entrance and take a left and walk down to the lights at McDonalds then take a right up to the Cowgate Bus Station Stop C and take the **First Bus** 

**44** to Madresfield Road and Sherrards Green then walk back to Jehovah Witness Temple (on the right) and take a right and walk up Langland Avenue and the ground is about 150 yards on the right





→ 23 mins

Train to **Great Malvern Railway Station** then walk up to the main Road and turn right walk down Avenue Road and continue straight on at the roundabout onto the B4208 and at the Building supplies building turn right up Sherrans Green Road and at the end cross the road and go straight past the church into Langlands Avenue and the ground is on the right after about 150 yards



44 or 44c

You can get the 44 or 44C to opposite Edgar Avenue and then walk down to St Marys House and turn right into Langlands avenue with the ground 150 yards on the right

#### **Admission**

Adults £4,

OAPs and Concessions: £2

(FA Cup & Vase Adults £5, Concessions £2.50)

### **Moreton Rovers**

**Ground -** London Road, Moreton-In-Marsh, GL56 0HN

**Main Telephone No: 07789515072** 

Nickname: The Mo Founded: 1996

**Capacity:** 1,500 (72 Seats)



#### **Driving to the Ground**



From the M5 Junction to junction 5 then from the south take third exit at the roundabout or first from North and take the A46 then take the third exit at the next roundabout and at the crossroads take a left at the end of the road take a right onto the A44 and at the Swan inn take a left and first right to stay on the A44 and take it through the town and the ground is 200 yards on the right after the railway bridge

#### **Public Transport/Walking**





 $\rightarrow$  5 mins

Train to **Morton Le Marsh Railway Station** from there walk over to the main road then walk down then take a left cross the railway bridge and follow the road and walk down the road the entrance to the ground is on the right.

#### Admission

Adults £6 OAP's/Students £2 Under 16's £1

#### **Programme**

£1.00

## **Newent Town**

Ground: Wildsmith Meadow, Malswick, Newent, GL18 1HE,

**Telephone:** 01531 821117

Founded: 1920

Capacity: 2,000 (75 Seated)
Team Nickname: The Daffs

#### **Driving to the Ground**



Take the M50 take junction 3 then take the first left and continue down the road and as you enter the village the ground is on the left and there is ample car parking.

#### **Public Transport & Walking**









Train to Gloucester Railway Station then walk down to the hub and take the Stagecoach in the West 32 bus to Malswick and then walk across the road to the ground.



#### **Admission**

Adults £6 OAP's/Students £4 Under 16's £2

#### **Programme**

£2.00

### **Shortwood United**

Ground - Meadowbank Shortwood Road, Shortwood GL6 0SJ

Main Telephone No: 01453 833936

Founded: 1900

Capacity: 2,000 (175 Seated)
Team Nickname: The Woods

#### **Driving to the Ground**





Leave the M5 at junction 13 then take the signs for Stroud and at the Selsey Hill roundabout take the first exit then at the next take the third exit onto the A46 and at the next set of lights take the right fork and then at the end of the road take a right. When entering Nailsworth from Stroud take the third exit at the mini roundabout, go up Spring Hill then after 30 yards turn left at Raffles Wine Warehouse, straight through the town and then turn left at Britannia

pub carry on for about a 1 mile until you come to Shortwood village you will see sign post at the fork in the road keep to the left follow on for quarter of a mile and the ground is opposite the church.

#### South



Leave the M4 at Junction 18 and take the signs for A46 Stroud and follow it to Nailsworth and when entering Nailsworth take first exit at the mini roundabout, go up Spring Hill then after 30 yards turn left at Raffles Wine Warehouse, straight through the town and then turn left at Britannia pub carry on for about a 1 mile until you come to Shortwood village you will see sign post at the fork in the road keep to the left follow on for quarter of a mile and the ground is opposite the church.



#### **Public Transport & Walking**



Train to **Gloucester Railway Station** then **Stagecoach West 30 bus** to Nailsworth then 20 minute walk to the ground. From the bus stop take a left up old Horsley Road and then second left into Shortwood Road the ground is at the end of the road just before the church take the path to the ground.

#### **Admission**

£8 for Adults.

£5 for concessions

£4 for children or free if they come in with an Adult

#### **Programmes**

£1.00

### **Stonehouse Town**

Ground - Oldends Lane, Stonehouse, GL10 2DG

Main Telephone No: Founded: 1900

Capacity: 2,000 (175 Seated)
Team Nickname: The Woods



#### **Driving to the Ground**



Take the M5 to junction 13 first exit from the north and third from the south onto the A419 and go straight on at the next roundabout then first exit at the next roundabout then second at the next roundabout then at the mini roundabout take the second exit into Oldends Lane and the ground is on the left after 20 yards.

#### **Public Transport**



Take the train to **Stonehouse Railway Station** and then walk up to Bath Road then turn right continue up the Bath Road and then after Timber Supports take a left into Oldlands Lane and go under the bridge and the ground is 50 yards on the right

#### **Admission**

£6 for Adults,

£3 for concessions

£1 for children or free if they come in with an Adult



#### **Programme**

£1.00

# Thornbury Town

Ground - Mundy PF, Kington Lane, Thornbury, Bristol BS35 1NA

Telephone: 01454 413645 Nickname: The Town Founded: 1898

**Capacity:** 1,500 (50 Seats)

#### **Driving to the Ground**



Take the M4 to junction 20 and then M5 to junction 16 and take the third exit at the roundabout onto Gloucester Road (A38) then continue and at the lights take a left for Thornbury and continue to the Village and in the High Street take the road to left marked Castle Street, take second left into Kington Road (signposted to the Cemetery and Mundy Playing Fields), first turning left after cemetery marked Mundy



#### **Public Transport**





Train to **Bristol Parkway Railway Station** and come out of the main entrance and take the **Stagecoach West 77 bus** Stop a going to Thornbury and alight at Rock Street and from there go straight on into Quaker Lane till the roundabout from there take a left marked Castle Street, take third left into Kington Road, first turning left after cemetery marked Mundy Playing Fields and a few yards to the ground.

#### Admission

Adults £6 Concessions and Children £1

#### Programme

£1.00

# **Tytherington Rocks**

**Ground** - Hardwicke Playing Field Woodlands Road Tytherington GL12 8UJ

**Telephone**: 07837 555776 **Nickname**: The Rocks

Founded: 1932

Capacity: 1,500 (50 Seats)

#### **Driving to the Ground**



Take the M4 to junction 20 and then M5 to junction 16 and take the third exit at the roundabout onto Gloucester Road (A38) then continue on the A38 then turn right for

Tytherington at traffic lights sign posted a Tytherington Quarry, take road down under the M5 motorway bridge at bottom of hill turn left and follow Woodlands Road to The Hardwicke Field.



#### **Public Transport & Walking**









→ 5 mins

Train to Yate Railway Station then walk over to the Shopping Centre Stop B walk a few yards to Stop E and take the Stagecoach West 622 bus to Stow Hill Road in Tytherington walk down and take the first left and walk up Woodlands Road and the ground is behind the trees on the right.

#### **Admission**

Adults £6
Concessions and Children £1

#### **Programme**

£1.00

## Wellington AFC

Ground - Wellington Playing Fields Wellington HR48AZ

**Telephone**: 01432 830620

Founded: 1968

Capacity: 1,500 (100 Seated)
Team Nickname: Wellies

#### **Driving to the Ground**



From the M5 Junction 7 and from the South first exit from the North third exit then first exit at the next roundabout onto Crockbarrow Way (Worcester By-Pass) and go through four

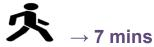
roundabouts then at the fifth take the first exit and head for Hereford and go straight on at two roundabouts and past Pegasus Junior FC ground (on the left) at the cross roads take right onto the A49. Then follow the signs into Wellington itself and the ground is behind Wellington Primary School and opposite St Margaret's Church down the lane on the left.



#### **Public Transport**







Train to **Hereford Railway Station** walk out of the main entrance at Stand 1 and take the **Yeomans Travel** 492 for Ludlow to Wellington Turn from their turn left and walk up to Wellington Primary School and then turn left and walk down the lane to the ground.

#### **Admission**

Adults £4 Concessions/ U16 £2

Plus - Cirencester Town Development and Kidlington Reserves

# Hellenic League Division Two South

### **Chalfont Wasps**

Ground - The Nest Playing Fields Crossleys Bowstridge Lane Chalfont St Giles HP8 4QN Telephone: 01494-875050

#### **Driving to the Ground**



Leave the A413 (Uxbridge to Amersham road) and turn into the village at the two mini roundabouts. Carry on through the village centre leaving the village green and Merlins Cave P.H. on your left hand side. After about 300 yards turn left into Bowstridge Lane and carry on up the hill. Turn right into Crossleys and continue straight on in to the Playing Fields. The Club House and Changing rooms are adjacent to the tennis courts



#### **Public Transport & Walking**









105

→ 18 mins

Take the Metropolitan Line to **Amersham Railway Station** then walk out to Hill Avenue Stop J and take the **Carousel Bus 105** bus to London Road Chalfont St Giles from there take the first left walking past Merlins Cave P.H. on your left hand side. After about 300 yards turn left into Bowstridge Lane and carry on up the hill. Turn right into Crossleys and continue straight on in to the Playing Fields and the Club House and Changing rooms are adjacent to the tennis courts.

#### **Admission**

Adults £6
Concessions and Children £1

#### **Programme**

£1.00

# Hellenic League Division Two North

### Caterton

Ground - Kilkenny Lane Carterton OX18 1DY

**Telephone**: 07810 652741

Nickname: The Ton Founded: 1918

**Capacity:** 1,500 (100 Seats)



#### **Driving to the Ground**



Leave A40 and follow B4477 for Carterton continue along Monahan Way turning right at roundabout, at traffic lights turn right onto Upavon Way and at the next set of lights turn right onto B4020 to Burford then take second right into Swinbrook Road carry onto Kilkenny Lane, a single-track road) and the ground & car park 200 metres on left hand side.

#### **Public Transport & Walking**





\ 1 mins







#### $\rightarrow$ 5 mins

From the West Take the Train to **Swindon Railway Station** then walk over to Swindon Bus Station which is only four minutes away then from Bay 13 then take **Stagecoach 66 bus** to Oxford Gloucester Road Bus Station then walk down to Bay 8 and take the **Stagecoach S2 bus** to Teasle Way then walk up and turn left the ground is 200 yards on the left hand side











→ 5 mins

From the East train to **Oxford Railway Station** then walk out onto George Street and turn left and walk ten minutes to Oxford Gloucester Road Bus Station then walk down to Bay 8 and take the **Stagecoach S2 bus** to Teasle Way then walk up and turn left the ground is 200 yards on the left hand side

#### **Admission**

Adults £6
Concessions and Children £1

**Programme** 

£1.00

### **Headington Amateurs**

Ground - Barton Recreation Ground Barton Village Road Oxford OX3 9LA Telephone: 01865 760489

#### **Public Transport & Walking**











→ 5 mins

Train to **Oxford Railway Station** then walk out of the Station Lane cross the road and turn left then take first right into Park Road cross the River Bridge past the Dukes Cut pub and follow the road right into New End Road and walk to the end and then take a right there is two bus stops look for the one that has the 8 there always moving them. Then take the **Oxford Bus Company 8** to Barton Village Road from here you follow the road to the top and the ground is on the left.



**Admission** 

Adults £6
Concessions and Children £1

**Programme** 

£1.00

## Letcombe

Ground – The Bourne Bassett Road Letcombe Regis OX12 9JU Telephone: 07765 144985

#### **Public Transport & Walking**











Train to **Didcot Parkway Railway Station** then walk out the main entrance and take the **Thame Travel X32 bus** to Market Place in Wantage then taxi to the ground



#### **Admission**

Adults £6
Concessions and Children £1

#### **Programme**

£1.00

### **Woodstock Town**

Ground - New Road Woodstock OX20 1PD

Telephone: 07944 418114

#### **Public Transport & Walking**









→ 5 mins

Train to Oxford Railway Station then walk out on to Park End Street then turn left and walk down cross over the river then at the lights cross the road into George Street and follow it left at the corner and then turn left into Chain Lane into the Bus Station at Stance 8 take the Stagecoach in Oxfordshire S3 to opposite the Marlborough Arms in Oxford Street Woodstock from there walk down and take the second left into New Road the entrance to the ground is on the right just after the bend in the road up the lane before the 1950's houses on the right the entrance on the left at the top of the lane.

#### **Admission**

Adults £6
Concessions and Children £1



**Programme** 

£1.00